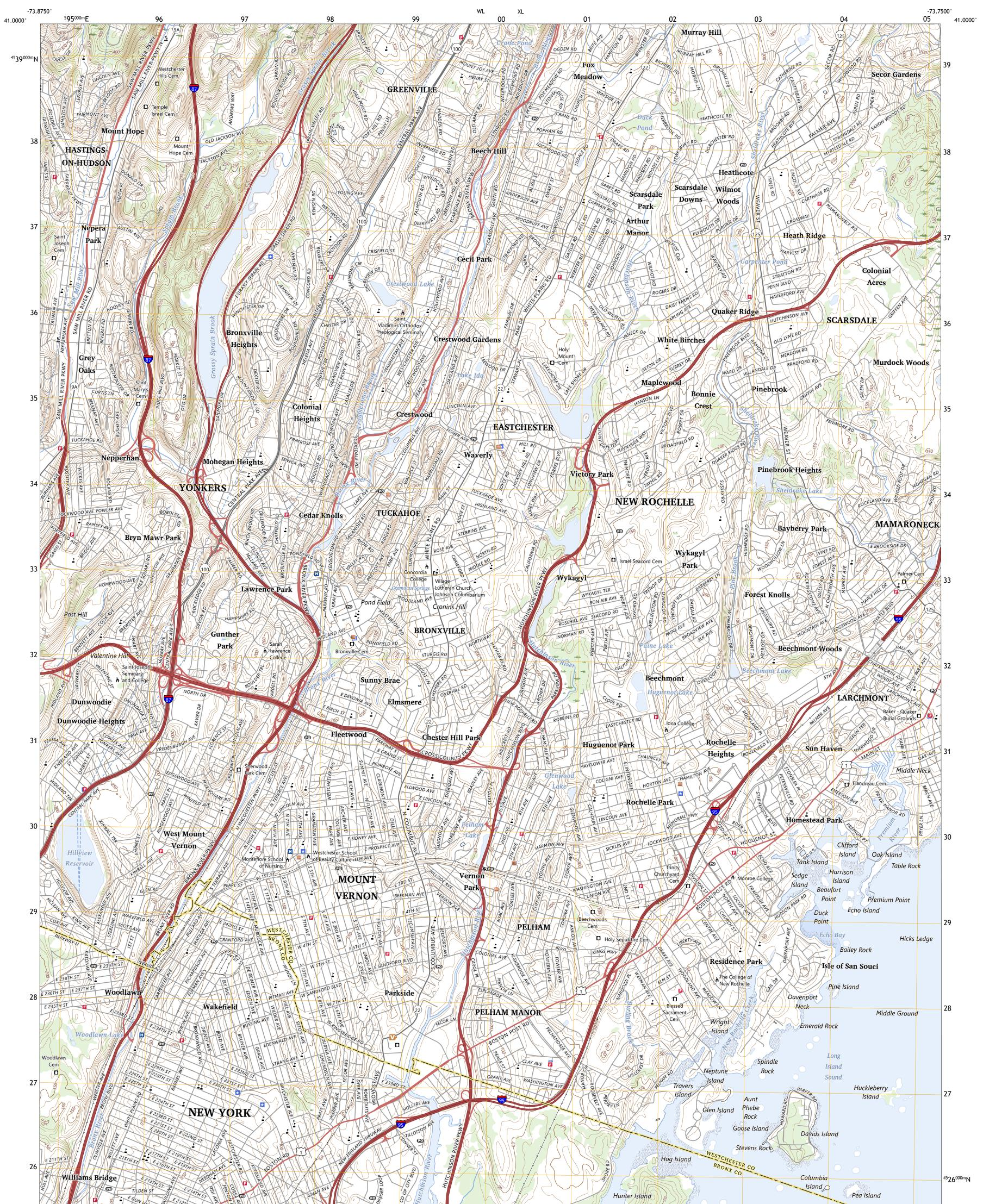
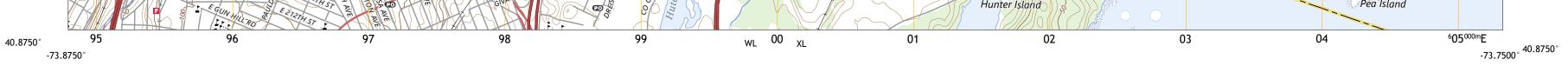
Science for a changing world U.S. DEPARTMENT OF THE INTERIOR **U.S. GEOLOGICAL SURVEY**



MOUNT VERNON QUADRANGLE NEW YORK 7.5-MINUTE SERIES

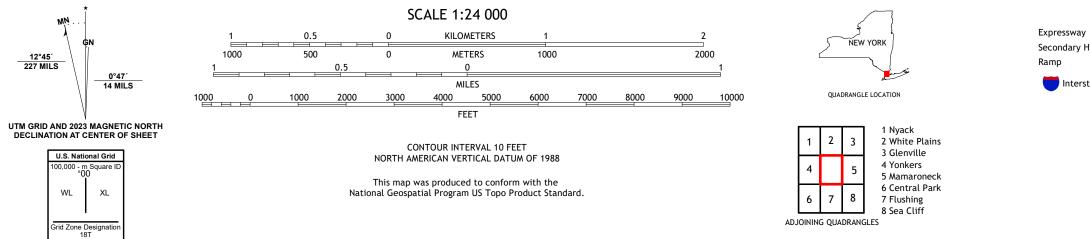




Produced by the United States Geological Survey North American Datum of 1983 (NAD83) World Geodetic System of 1984 (WGS84). Projection and 1 000-meter grid: Universal Transverse Mercator, Zone 18T This map is not a legal document. Boundaries may be generalized for this map scale. Private lands within government reservations may not be shown. Obtain permission before entering private lands.

Imagery... Roads..... ...NAIP, August 2017 - December 2017 Names....National Hydrography Dataset, 2002 - 2022National Elevation Dataset, 2015Multiple sources; see metadata file 2020 - 2022 Hydrography..... Contours.. Boundaries... ..FWS National Wetlands Inventory 2008 - 2011 Wetlands...

12°45′ 227 MILS





MOUNT VERNON, NY

2023

