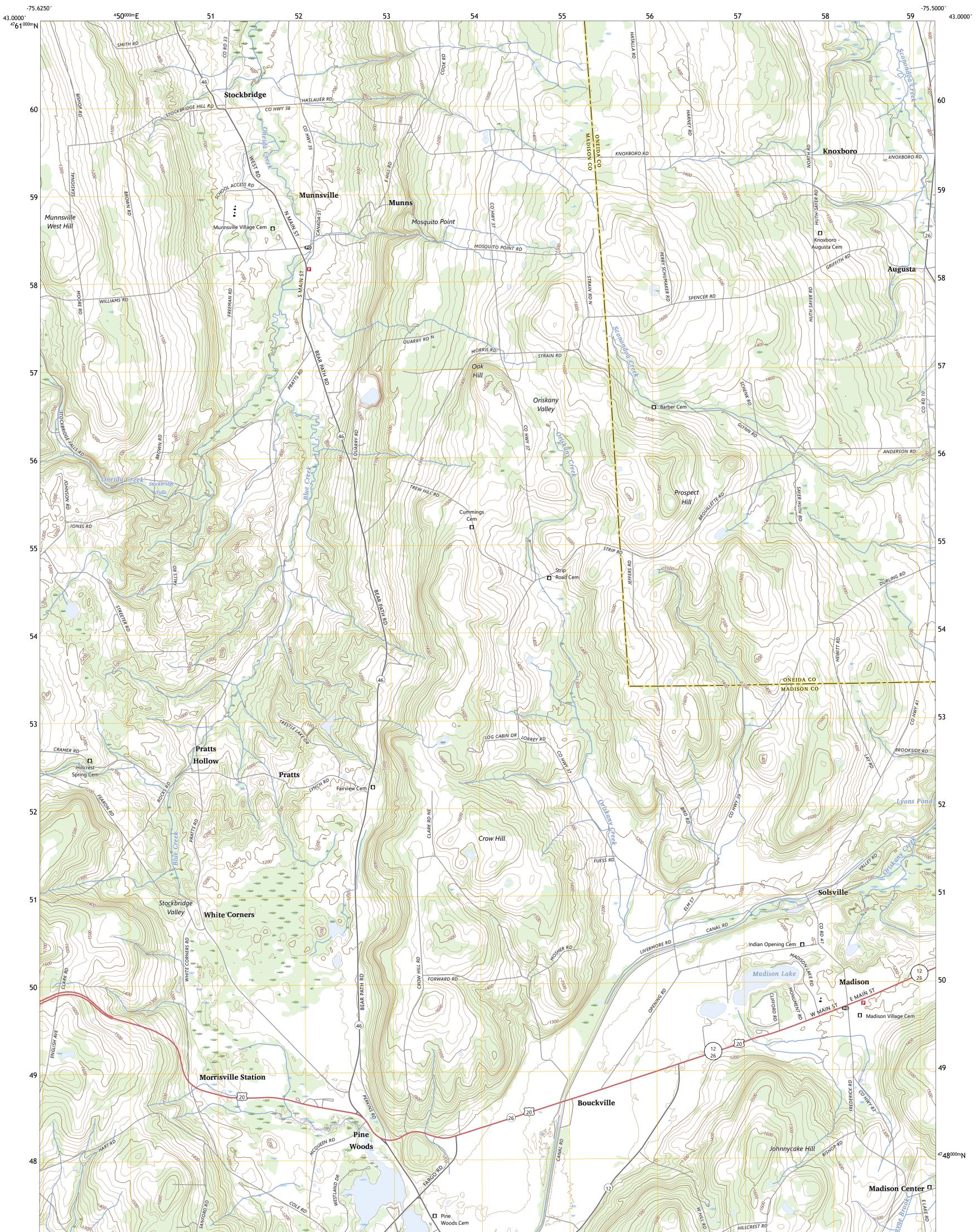





MUNNSVILLE QUADRANGLE NEW YORK 7.5-MINUTE SERIES





Produced by the United States Geological Survey North American Datum of 1983 (NAD83) World Geodetic System of 1984 (WGS84). Projection and 1 000-meter grid:Universal Transverse Mercator, Zone 18T This map is not a legal document. Boundaries may be generalized for this map scale. Private lands within government reservations may not be shown. Obtain permission before entering private lands.

Imagery.... Roads..... Names.....NAIP, September 2017 - December 2017 U.S. Census Bureau, 2016GNIS, 1980 - 2023National Hydrography Dataset, 2001 - 2020National Elevation Dataset, 2017Multiple sources; see metadata file 2021 - 2022 Hydrography..... Contours.. Boundaries.... ..FWS National Wetlands Inventory 1982 - 1985 Wetlands...

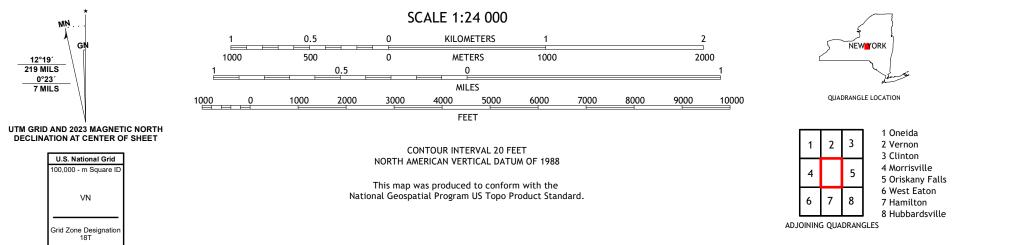
MŅ.

12°19′ 219 MILS

0°23′ 7 MILS

GI

VN



ROAD CLASSIFICATION Expressway Local Connector Local Road Secondary Hwy 🗕 _____ Ramp 4WD _____ US Route State Route Interstate Route

