
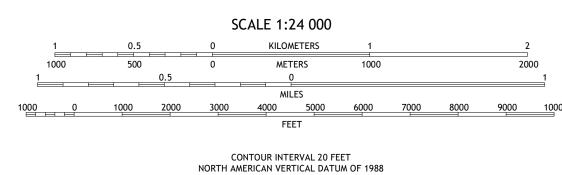


..FWS National Wetlands Inventory 1981 - 1985

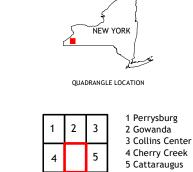


PG

Grid Zone Designation



This map was produced to conform with the National Geospatial Program US Topo Product Standard.



ADJOINING QUADRANGLES

6 Kennedy 7 Randolph

8 Little Valley

