


North American Datum of 1983 (NAD83) World Geodetic System of 1984 (WGS84). Projection and 1 000-meter grid:Universal Transverse Mercator, Zone 18T This map is not a legal document. Boundaries may be generalized for this map scale. Private lands within government reservations may not be shown. Obtain permission before entering private lands. Imagery.... Roads..... Names..... Hydrography.....

Wetlands Inventory 1985 - 1986

Produced by the United States Geological Survey

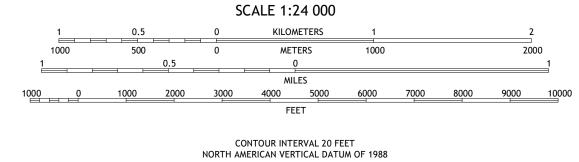
Boundaries....



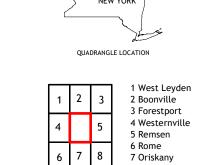
VP

VN

Grid Zone Designation



This map was produced to conform with the National Geospatial Program US Topo Product Standard.



ADJOINING QUADRANGLES

8 South Trenton

Secondary Hwy -

Interstate Route

Ramp

ROAD CLASSIFICATION

US Route

Local Road

4WD