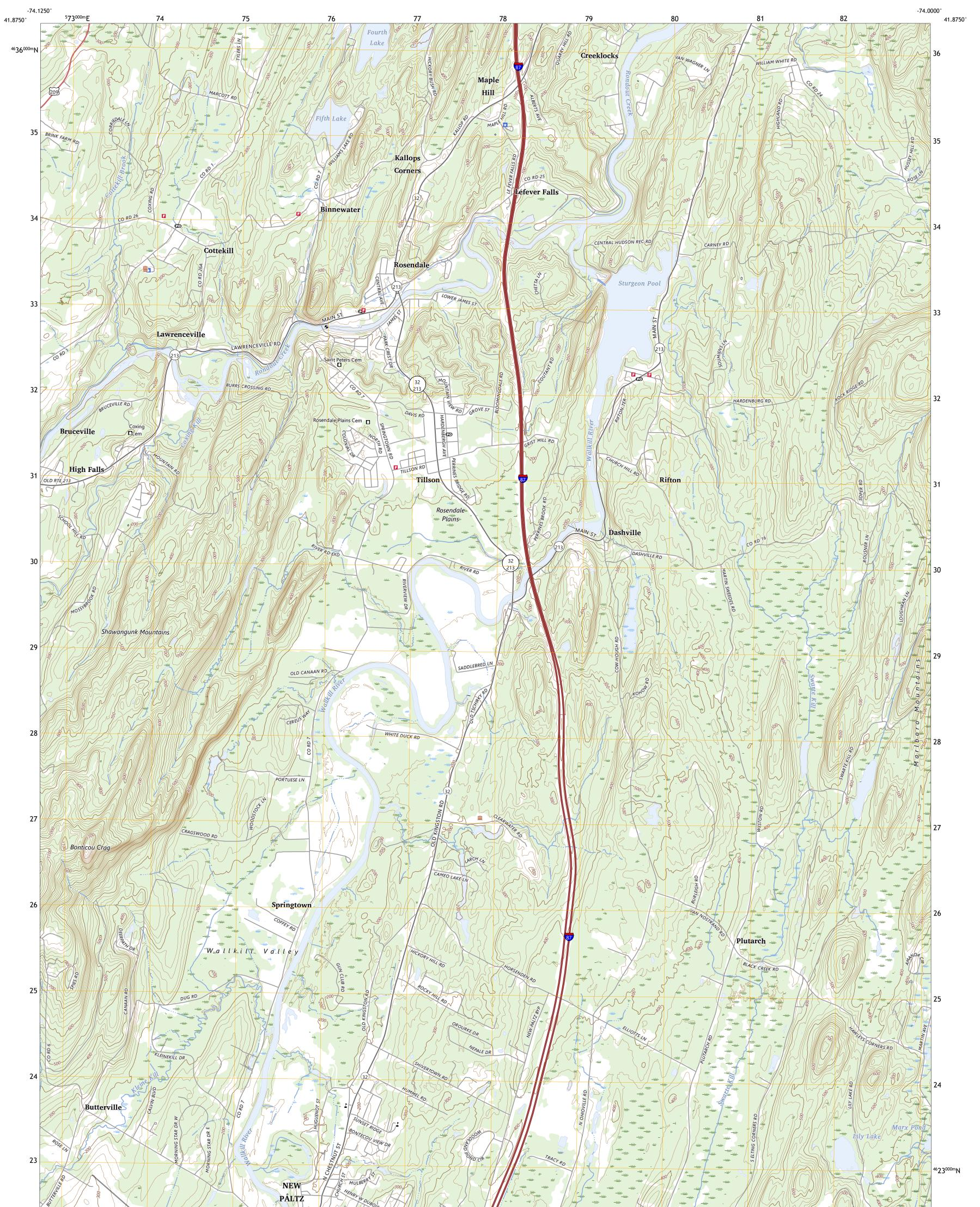
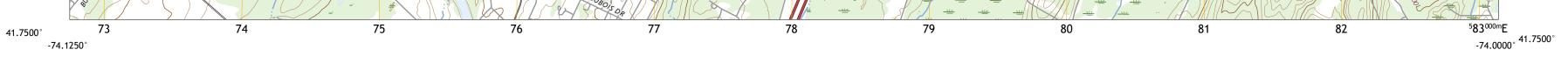


## U.S. DEPARTMENT OF THE INTERIOR U.S. GEOLOGICAL SURVEY



ROSENDALE QUADRANGLE NEW YORK - ULSTER COUNTY 7.5-MINUTE SERIES



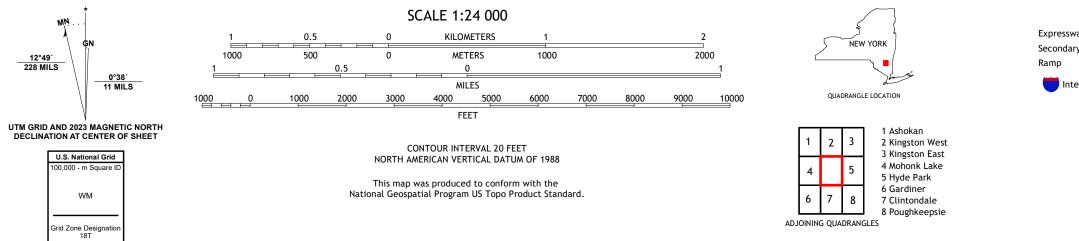


Produced by the United States Geological Survey North American Datum of 1983 (NAD83) World Geodetic System of 1984 (WGS84). Projection and 1 000-meter grid:Universal Transverse Mercator, Zone 18T This map is not a legal document. Boundaries may be generalized for this map scale. Private lands within government reservations may not be shown. Obtain permission before entering private lands.

Imagery.... Roads..... Names..... Hydrography..... Contours.. Boundaries.... ..FWS National Wetlands Inventory 1990 - 2004 Wetlands...

MŅ

12°49′ 228 MILS





ROSENDALE, NY

2023

