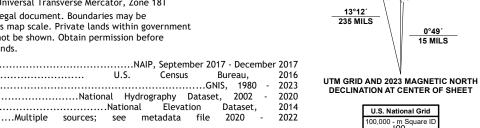


Produced by the United States Geological Survey

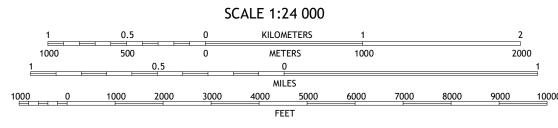
Boundaries...



WN

Grid Zone Designati 18T

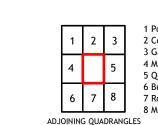
Wetlands Inventory 1985 - 1986



CONTOUR INTERVAL 10 FEET

NORTH AMERICAN VERTICAL DATUM OF 1988

This map was produced to conform with the National Geospatial Program US Topo Product Standard.



QUADRANGLE LOCATION