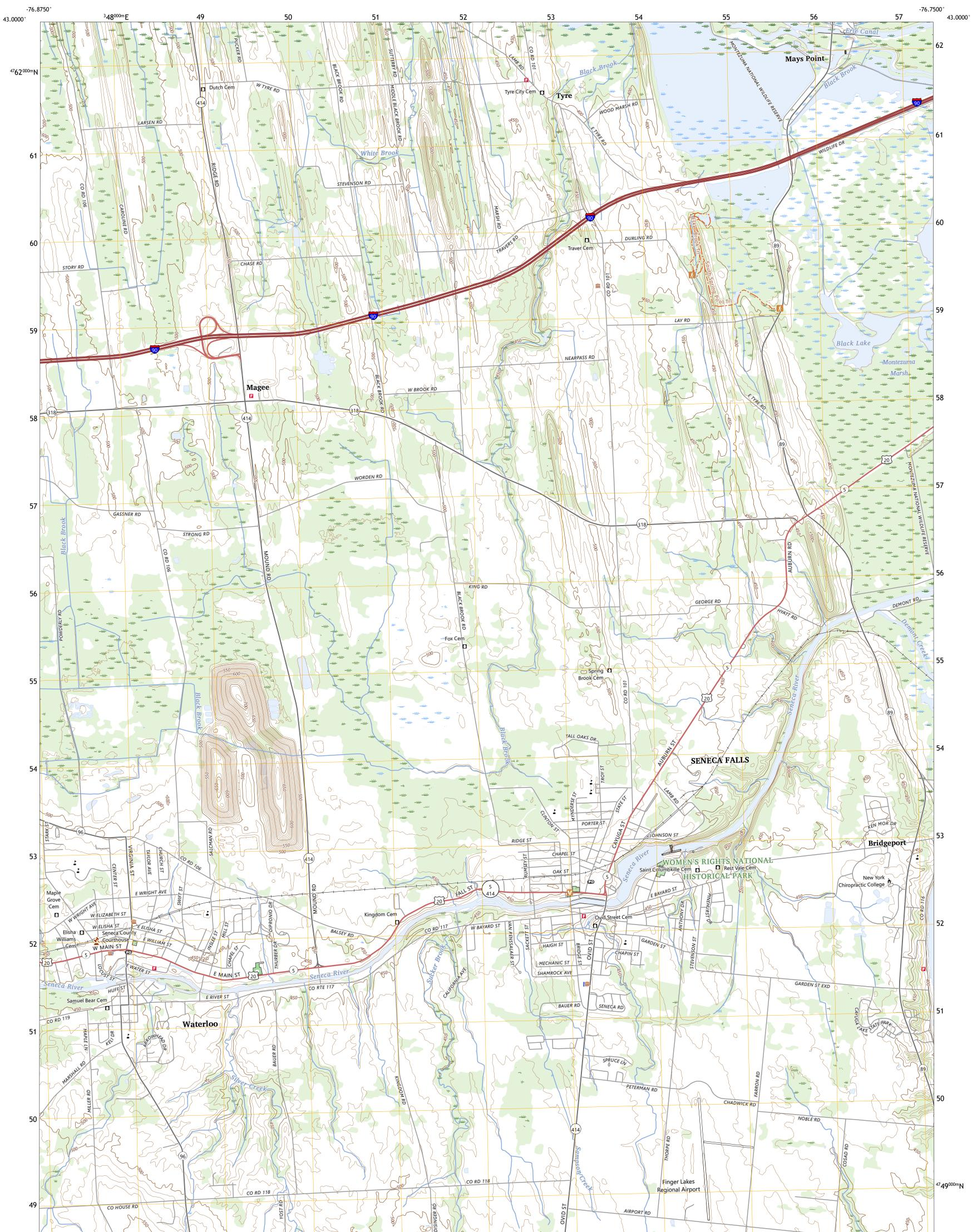
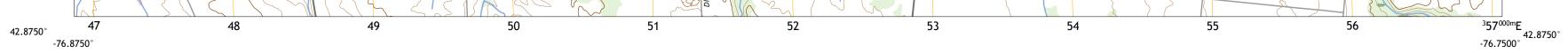
Science for a changing world U.S. DEPARTMENT OF THE INTERIOR U.S. GEOLOGICAL SURVEY




SENECA FALLS QUADRANGLE NEW YORK - SENECA COUNTY 7.5-MINUTE SERIES





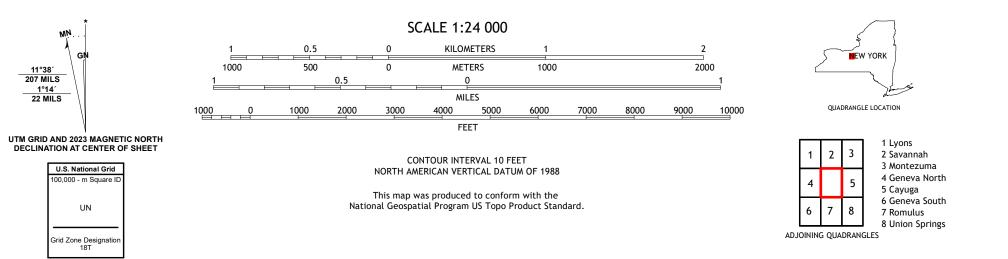
Produced by the United States Geological Survey North American Datum of 1983 (NAD83) World Geodetic System of 1984 (WGS84). Projection and 1 000-meter grid:Universal Transverse Mercator, Zone 18T This map is not a legal document. Boundaries may be generalized for this map scale. Private lands within government reservations may not be shown. Obtain permission before entering private lands.



MŅ.

11°38′ 207 MILS

1°14′ 22 MILS



ROAD CLASSIFICATION Expressway Local Connector _____ Local Road Secondary Hwy _____ Ramp 4WD US Route State Route lnterstate Route

