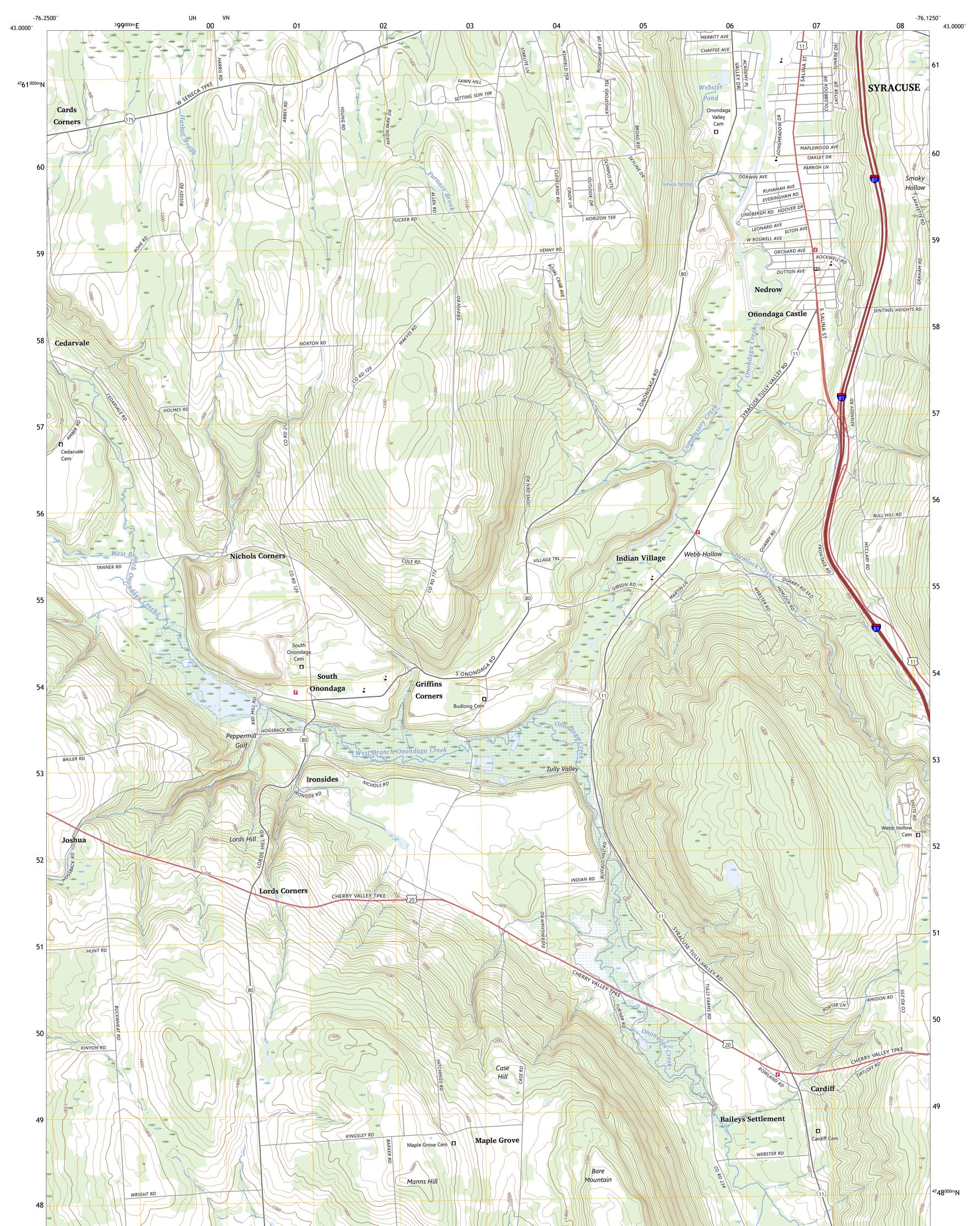
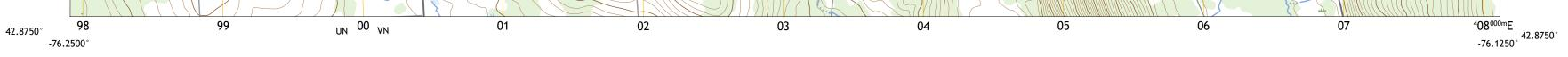
Science for a changing world U.S. DEPARTMENT OF THE INTERIOR U.S. GEOLOGICAL SURVEY




SOUTH ONONDAGA QUADRANGLE NEW YORK - ONONDAGA COUNTY 7.5-MINUTE SERIES

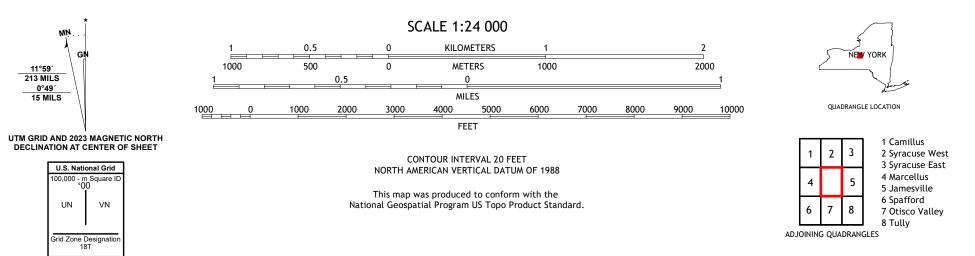


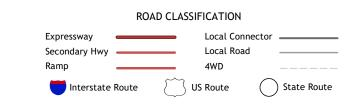


Produced by the United States Geological Survey North American Datum of 1983 (NAD83) World Geodetic System of 1984 (WGS84). Projection and 1 000-meter grid:Universal Transverse Mercator, Zone 18T This map is not a legal document. Boundaries may be generalized for this map scale. Private lands within government reservations may not be shown. Obtain permission before entering private lands.



11°59′ 213 MILS







2023

NSN. 7 6 4 3 0 1 6 3 8 7 2 0 0 NGAREF NO.U S G S X 2 4 K 4 2 2 6 2