
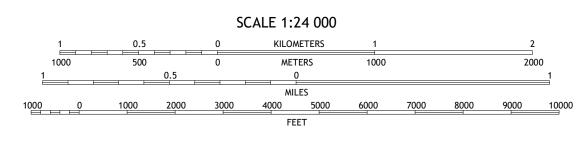


Wetlands...

..FWS National Wetlands Inventory 2002 - 2010



Grid Zone Designati 17T

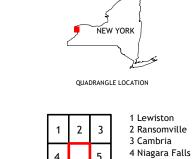


CONTOUR INTERVAL 5 FEET

NORTH AMERICAN VERTICAL DATUM OF 1988

This map was produced to conform with the

National Geospatial Program US Topo Product Standard.



ADJOINING QUADRANGLES

5 Tonawanda East

6 Buffalo NW OE W 7 Buffalo NW

8 Buffalo NE

