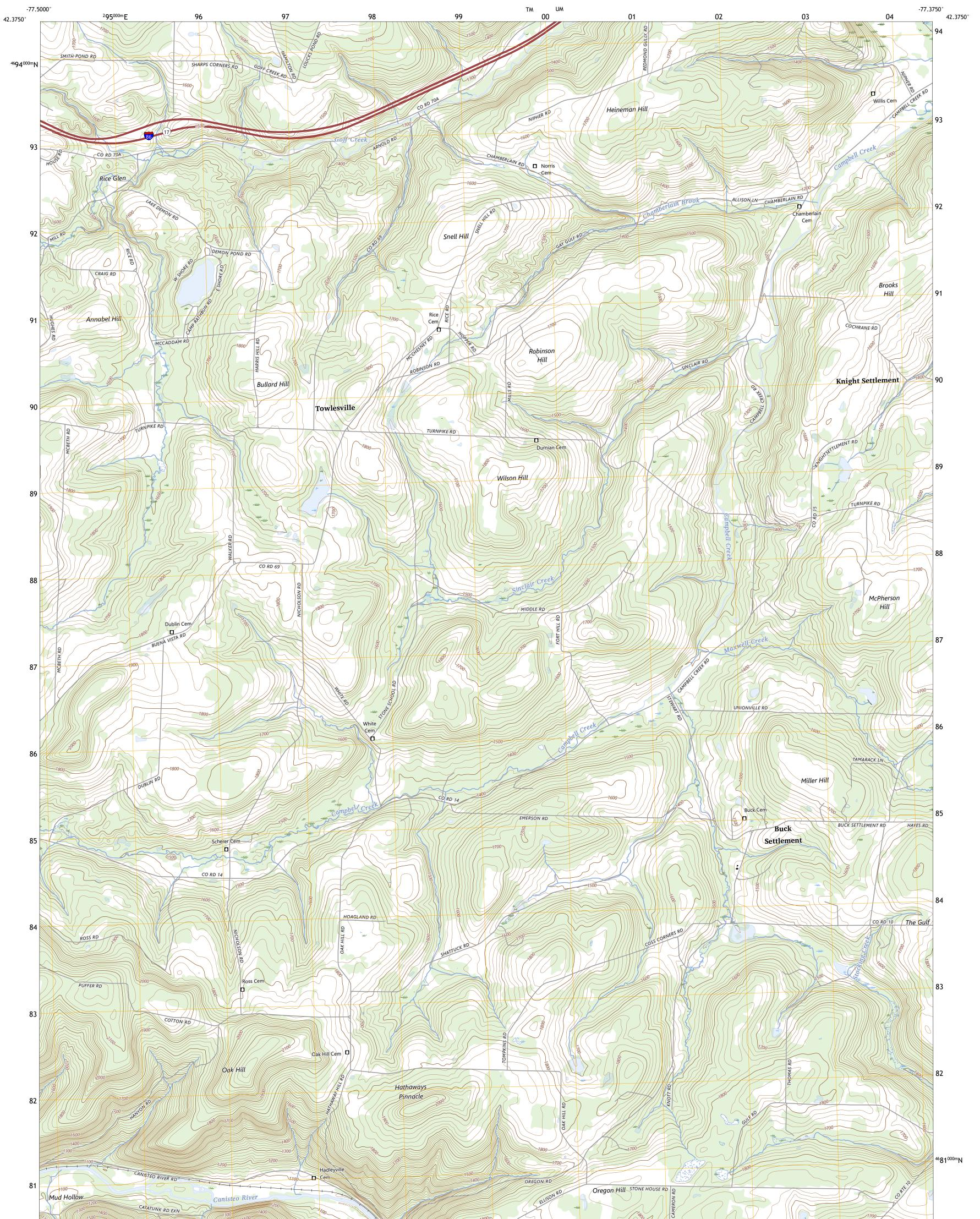
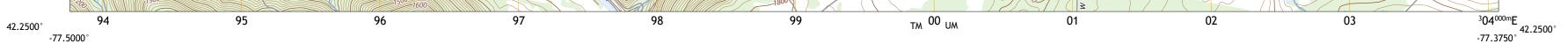


U.S. DEPARTMENT OF THE INTERIOR U.S. GEOLOGICAL SURVEY



TOWLESVILLE QUADRANGLE NEW YORK - STEUBEN COUNTY 7.5-MINUTE SERIES





Produced by the United States Geological Survey North American Datum of 1983 (NAD83) World Geodetic System of 1984 (WGS84). Projection and 1 000-meter grid:Universal Transverse Mercator, Zone 18T This map is not a legal document. Boundaries may be generalized for this map scale. Private lands within government reservations may not be shown. Obtain permission before entering private lands.

.....NAIP, October 2017 - December 2017U.S. Census Bureau, 2016GNIS, 1980 - 2022National Hydrography Dataset, 2001 - 2021National Elevation Dataset, 1998 ources; see metadata file 2021 - 2022 Imagery.... Roads..... Names..... Hydrography..... Contours.. Boundaries... ...Multiple sources; National Wetlands ..FWS 1985 Wetlands... Inventory

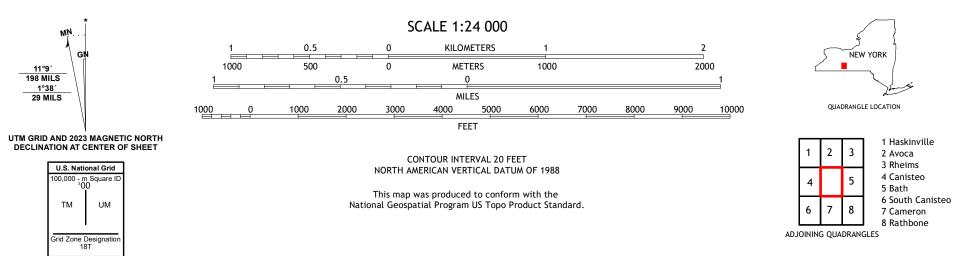
MN

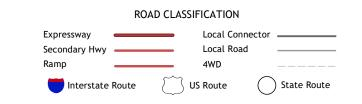
ТМ

11°9′ 198 MILS

1°38′ 29 MILS

GN





TOWLESVILLE, NY 2023

