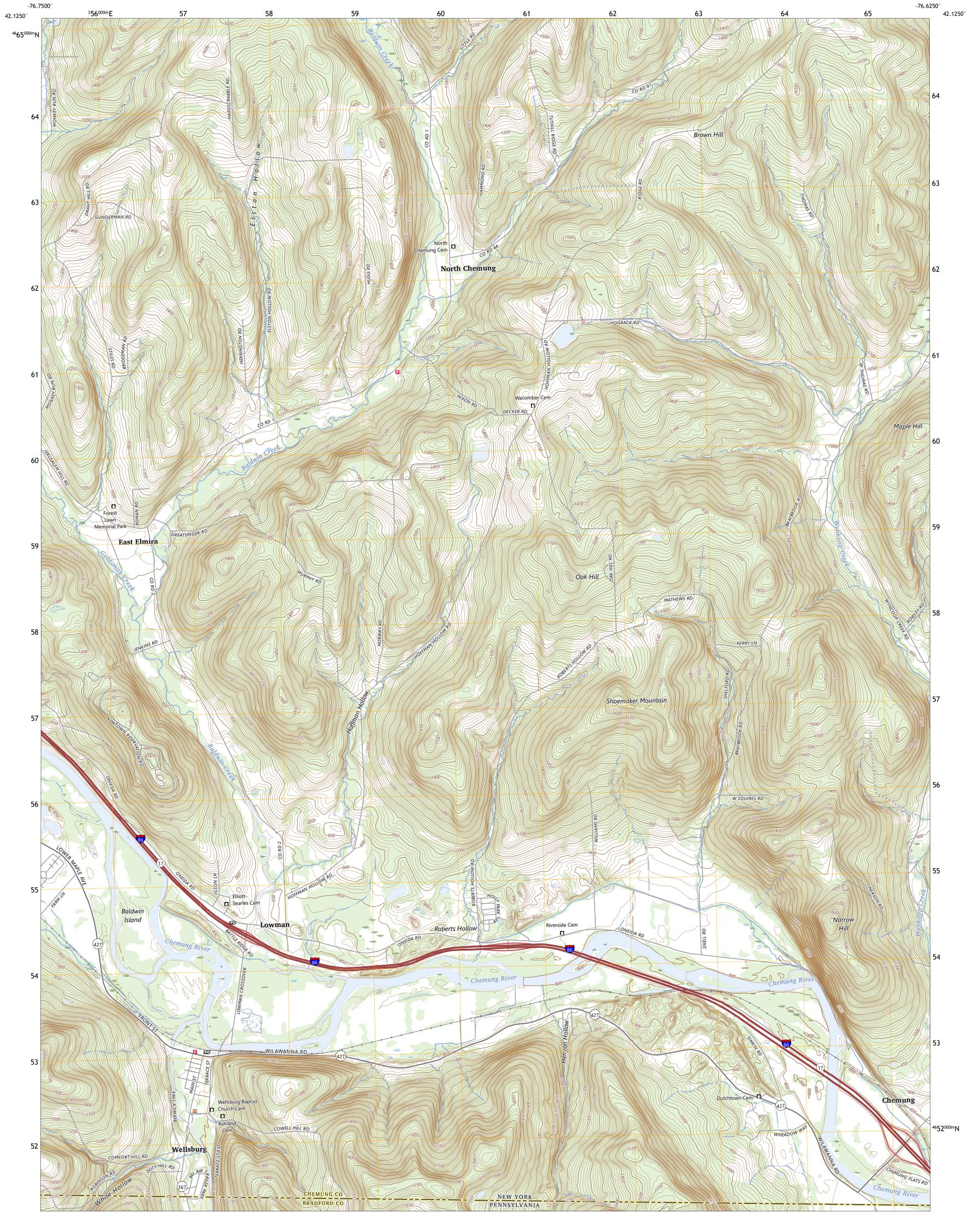





WELLSBURG QUADRANGLE NEW YORK - PENNSYLVANIA 7.5-MINUTE SERIES





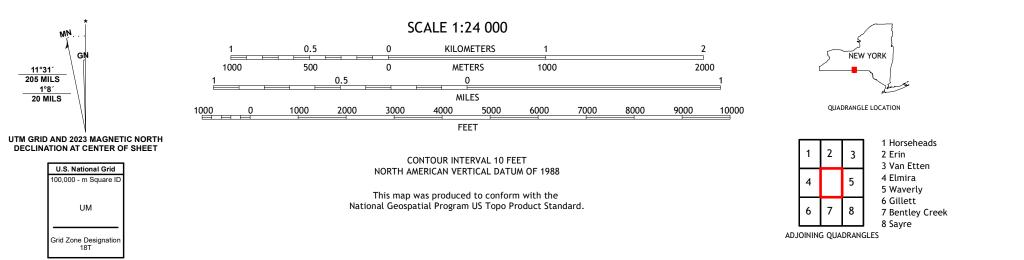
Produced by the United States Geological Survey North American Datum of 1983 (NAD83) World Geodetic System of 1984 (WGS84). Projection and 1 000-meter grid:Universal Transverse Mercator, Zone 18T This map is not a legal document. Boundaries may be generalized for this map scale. Private lands within government reservations may not be shown. Obtain permission before entering private lands.



MŅ.

11°31′ 205 MILS

1°8′ 20 MILS





WELLSBURG, NY, PA

2023

