

PORK BAY TRL

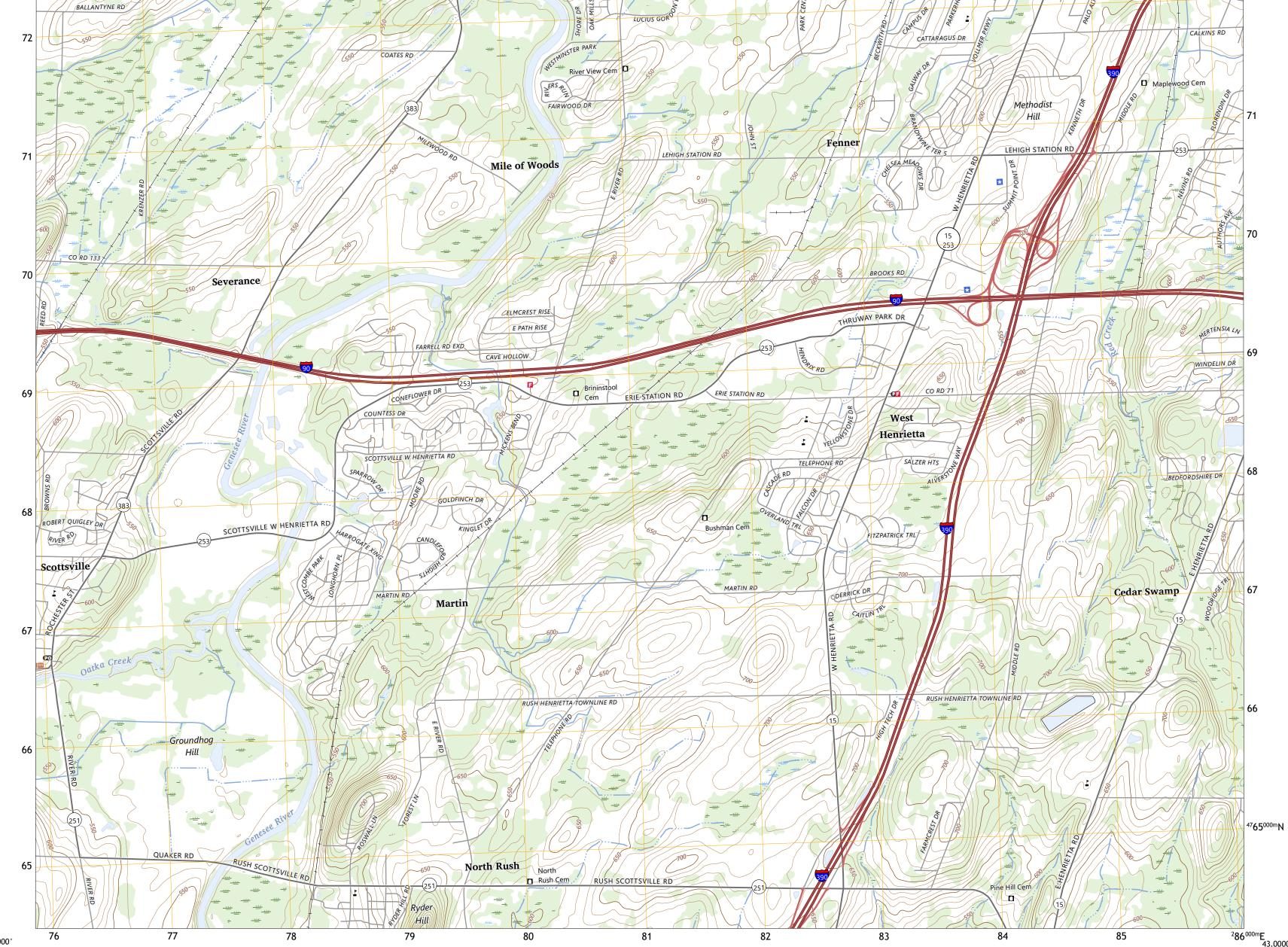
enesee River

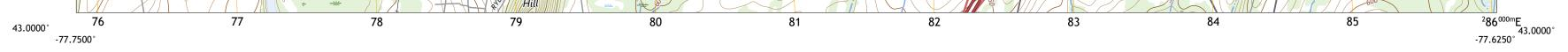
CO RD 81 Bailey

WEST HENRIETTA QUADRANGLE


72

CO RD 81 550-14





Produced by the United States Geological Survey North American Datum of 1983 (NAD83) World Geodetic System of 1984 (WGS84). Projection and 1 000-meter grid:Universal Transverse Mercator, Zone 18T This map is not a legal document. Boundaries may be generalized for this map scale. Private lands within government reservations may not be shown. Obtain permission before entering private lands.



MN

0,000 - m Squa

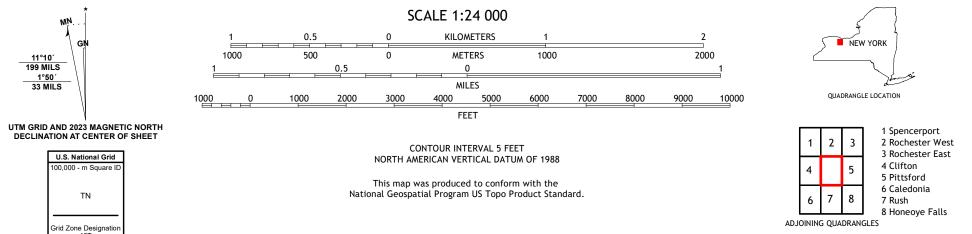
ΤN

Grid Zone Designati 18T

11°10′ 199 MILS

1°50′ 33 MILS

U.S. DEPARTMENT OF THE INTERIOR





2023



