

U.S. National Grid 100,000 - m Square ID

WN

Grid Zone Designation

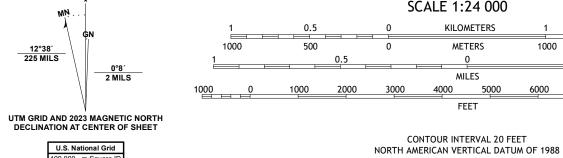
entering private lands.

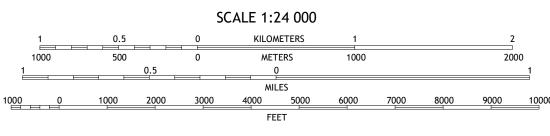
Hydrography.....

Imagery.... Roads..... Names.....

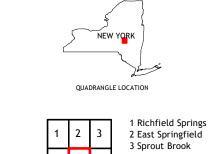
Boundaries....

Wetlands....





This map was produced to conform with the National Geospatial Program US Topo Product Standard.



ADJOINING QUADRANGLES

4 Cooperstown 5 South Valley

6 Milford

7 Schenevus

8 Charlotteville

