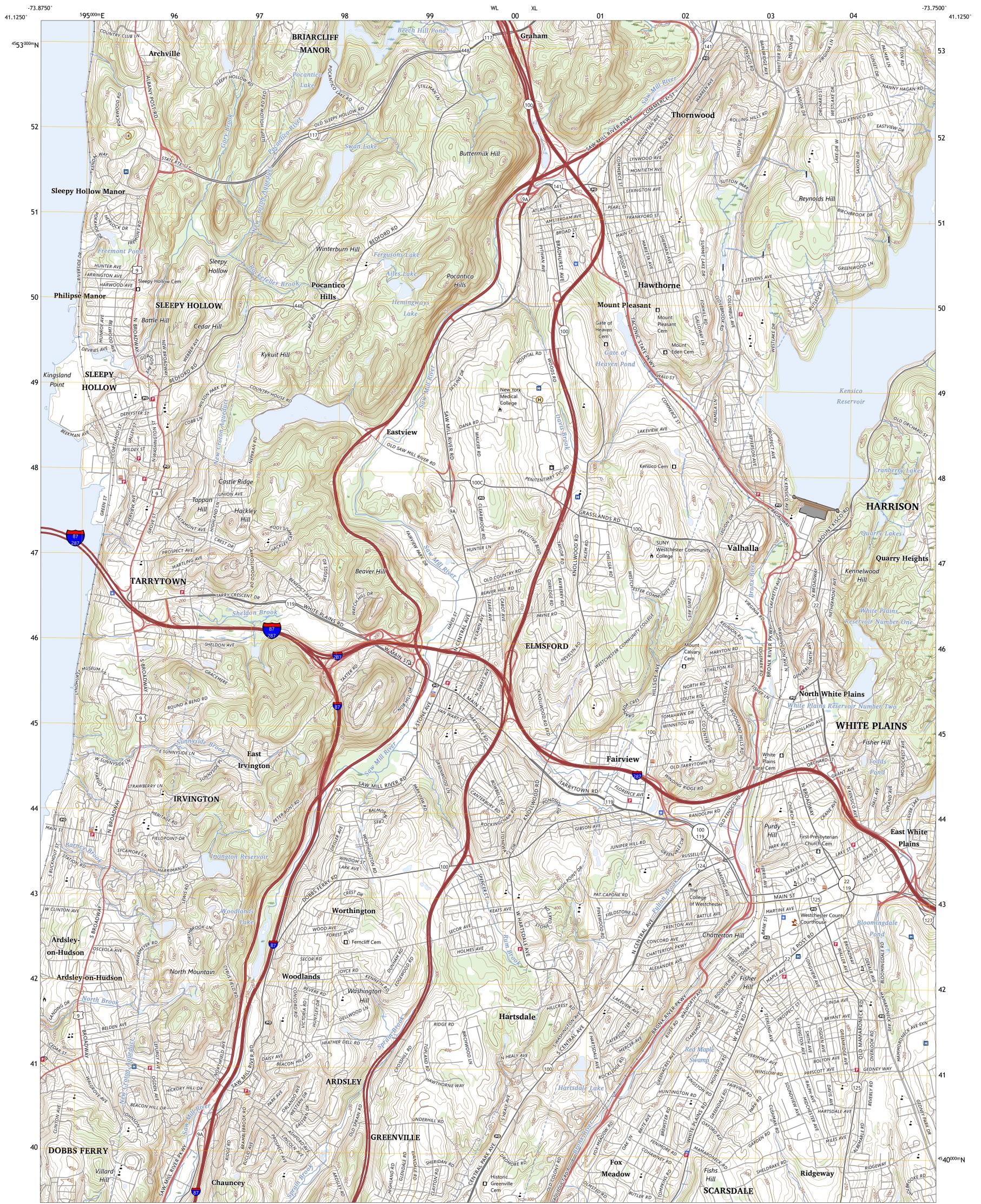
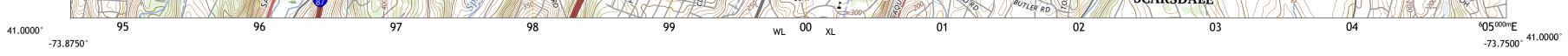


## U.S. DEPARTMENT OF THE INTERIOR U.S. GEOLOGICAL SURVEY



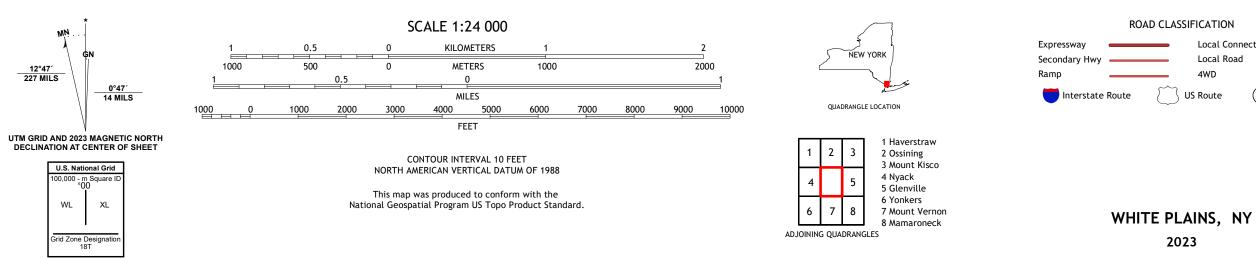
WHITE PLAINS QUADRANGLE **NEW YORK - WESTCHESTER COUNTY** 7.5-MINUTE SERIES





Produced by the United States Geological Survey North American Datum of 1983 (NAD83) World Geodetic System of 1984 (WGS84). Projection and 1 000-meter grid: Universal Transverse Mercator, Zone 18T This map is not a legal document. Boundaries may be generalized for this map scale. Private lands within government reservations may not be shown. Obtain permission before entering private lands.

Imagery.... Roads..... ...NAIP, August 2017 - December 2017 U.S. Census Bureau, 2016 ......GNIS, 1980 - 2023 Names.... .....National Hydrography Dataset, 2002 - 2022 .....National Elevation Dataset, 1999 ....Multiple sources; see metadata file 2021 - 2022 Hydrography..... Contours.. Boundaries... ..FWS National Wetlands Inventory 1990 - 2011 Wetlands...



Local Connector \_\_\_\_

State Route

Local Road

4WD