




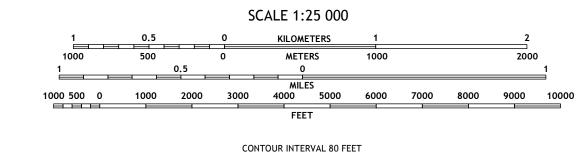
Produced by the United States Geological Survey North American Datum of 1983 (NAD83) World Geodetic System of 1984 (WGS84). Projection and 1 000-meter grid:Universal Transverse Mercator, Zone 8V

This map is not a legal document. Boundaries may be generalized for this map scale. Private lands within government reservations may not be shown. Obtain permission before entering private lands.

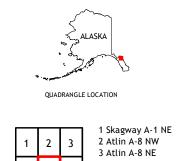
.....National Hydrography Dataset, 2002 - 2016
......National Elevation Dataset, 2016
sources; see metadata file 2017
......BLM, 2008 - 2017 Wetlands Inventory 1979



Grid Zone Designati 8V



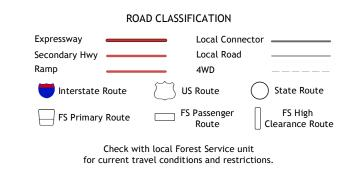
CONTOUR INTERVAL 80 FEET NORTH AMERICAN VERTICAL DATUM OF 1988 This map was produced to conform with the National Geospatial Program US Topo Product Standard, 2011. A metadata file associated with this product is draft version 0.6.17



ADJOINING QUADRANGLES

4 Skagway A-1 SE 5 Atlin A-8 SE

6 Juneau D-4 NE 7 Juneau D-3 NW 8 Juneau D-3 NE



ATLIN A-8 SW, AK 2017

