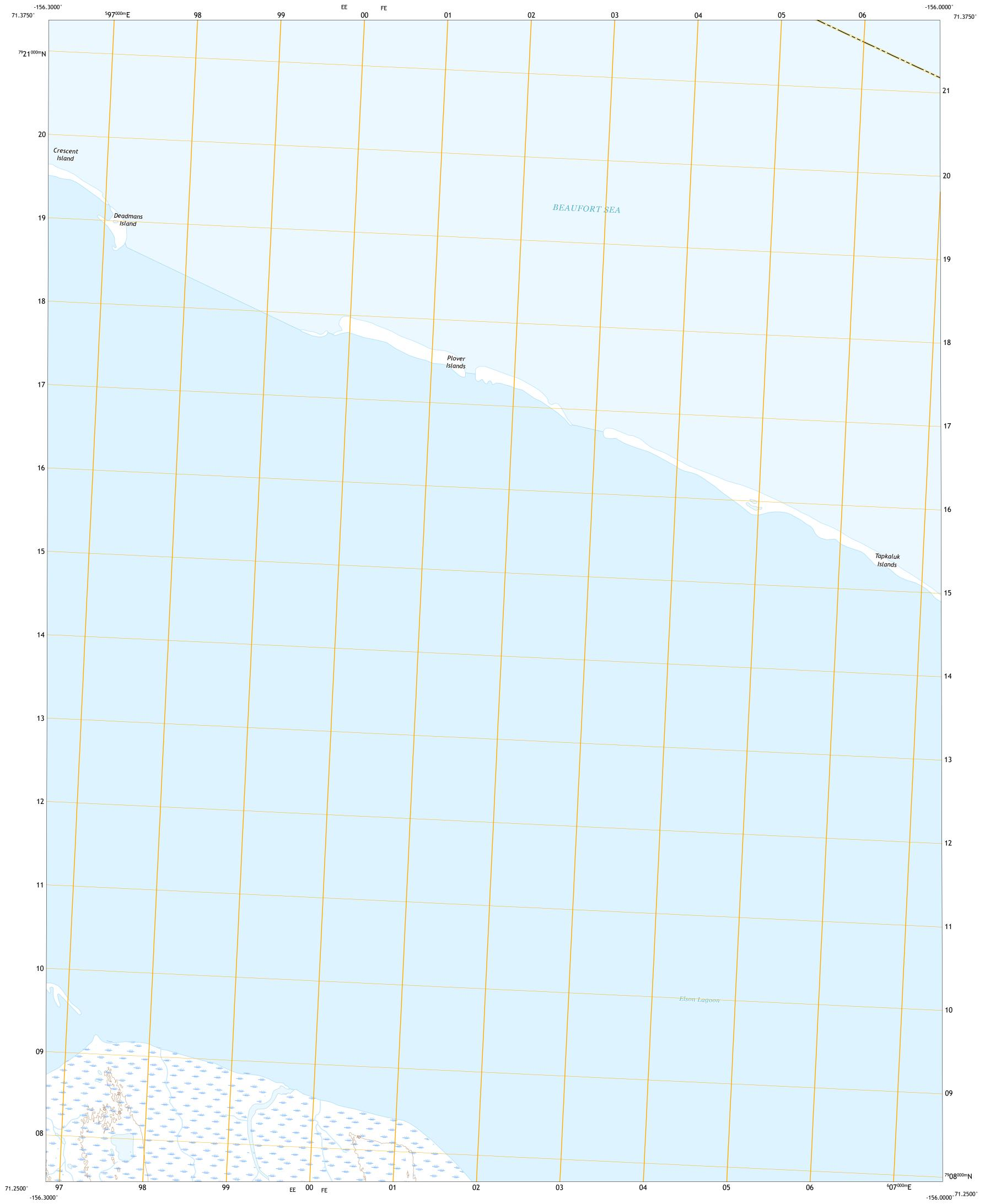





BARROW B-3 SW QUADRANGLE ALASKA - NORTH SLOPE BOROUGH 7.5-MINUTE SERIES



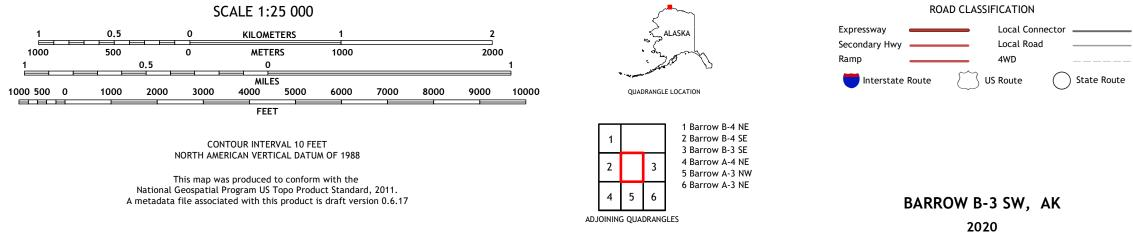


1000

13°59′ 249 MILS

2°42′ 48 MILS

UTM GRID AND 2019 MAGNETIC NORTH DECLINATION AT CENTER OF SHEET



North American Datum of 1983 (NAD83) World Geodetic System of 1984 (WGS84). Projection and 1 000-meter grid:Universal Transverse Mercator, Zone 4W\5W This map is not a legal document. Boundaries may be generalized for this map scale. Private lands within government reservations may not be shown. Obtain permission before entering private lands. 

-156.3000°