
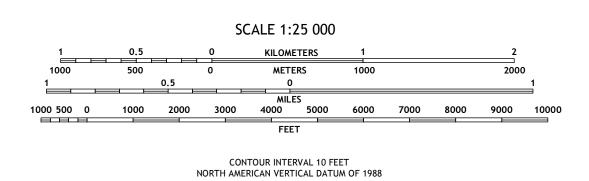


-148.7500°

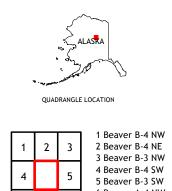


VU

Grid Zone Designat 6W



This map was produced to conform with the National Geospatial Program US Topo Product Standard, 2011. A metadata file associated with this product is draft version 0.6.17



ADJOINING QUADRANGLES

6 Beaver A-4 NW

7 Beaver A-4 NE

8 Beaver A-3 NW



-148.5000°