
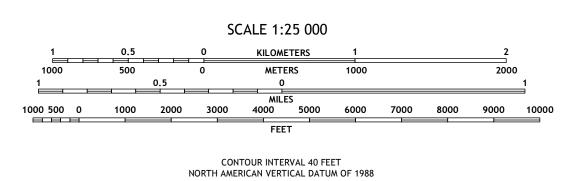


-164.7500°

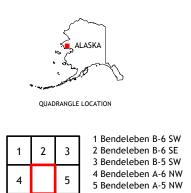


WN

Grid Zone Designat 3W



This map was produced to conform with the National Geospatial Program US Topo Product Standard, 2011. A metadata file associated with this product is draft version 0.6.17



ADJOINING QUADRANGLES

7 8 6 Bendeleben A-6 SW 7 Bendeleben A-6 SE 8 Bendeleben A-5 SW



-164.5000°