
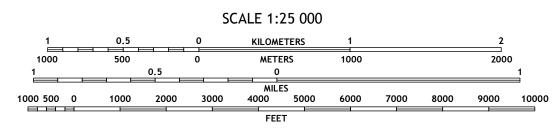


-160.1250°



DM

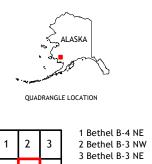
Grid Zone Designation



FEET

CONTOUR INTERVAL 10 FEET
NORTH AMERICAN VERTICAL DATUM OF 1988

This map was produced to conform with the
National Geospatial Program US Topo Product Standard, 2011.
A metadata file associated with this product is draft version 0.6.17



ADJOINING QUADRANGLES

4 Bethel B-4 SE 5 Bethel B-3 SE

6 Bethel A-4 NE 7 Bethel A-3 NW 8 Bethel A-3 NE





-159.9375°