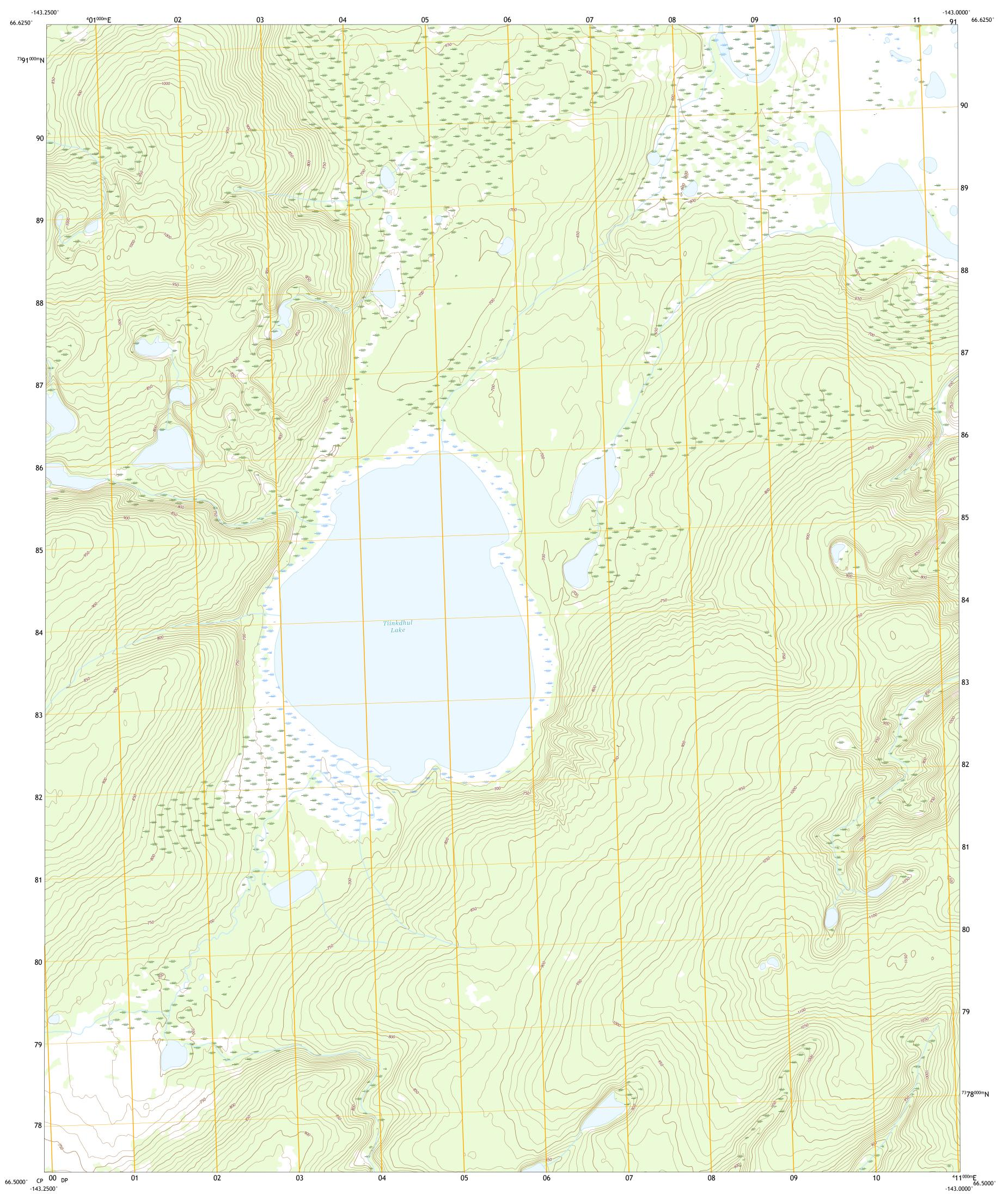
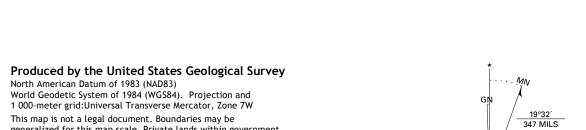
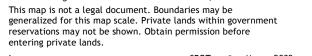




## BLACK RIVER C-5 SE QUADRANGLE ALASKA - YUKON-KOYUKUK CENSUS AREA 7.5-MINUTE SERIES







Imagery......SPOT, © May 2009 - June 2010 Roads......GNIS, Not Available Names........GNIS, Not Available Hydrography......National Hydrography Dataset, 2002 - 2018 Contours.....National Elevation Dataset, 2018 Boundaries.....Multiple sources; see metadata file 2016 - 2017 Public Land Survey System......BLM, 2008 Wetlands......BLM, 2008

