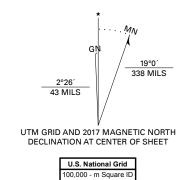




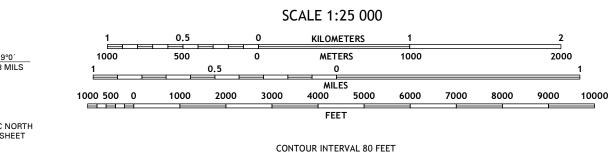
North American Datum of 1983 (NAD83) World Geodetic System of 1984 (WGS84). Projection and 1 000-meter grid:Universal Transverse Mercator, Zone 9V

This map is not a legal document. Boundaries may be generalized for this map scale. Private lands within government reservations may not be shown. Obtain permission before entering private lands.



UC


Grid Zone Designati 9V

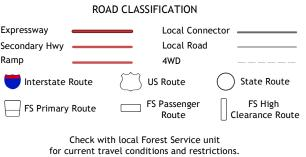






ADJOINING QUADRANGLES





BRADFIELD CANAL C-6 NW, AK, BC