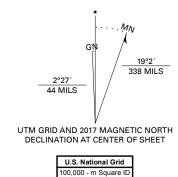




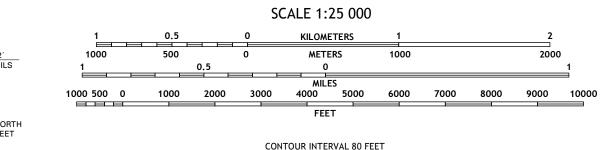
Produced by the United States Geological Survey North American Datum of 1983 (NAD83) World Geodetic System of 1984 (WGS84). Projection and 1 000-meter grid:Universal Transverse Mercator, Zone 9V

This map is not a legal document. Boundaries may be generalized for this map scale. Private lands within government reservations may not be shown. Obtain permission before entering private lands.

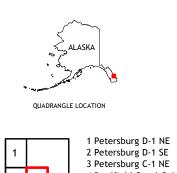


UD

UC

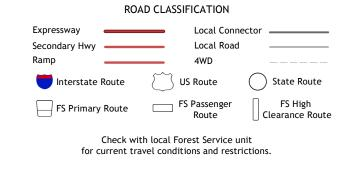






ADJOINING QUADRANGLES

4 Bradfield Canal C-6 NW 5 Bradfield Canal C-6 NE



BRADFIELD CANAL D-6 SW, AK, BC 2017