
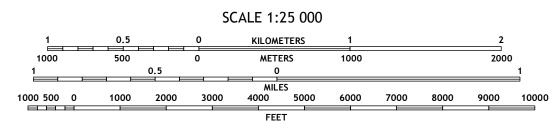


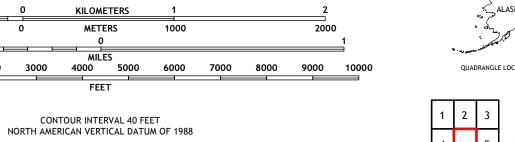
Imagery.... Roads..... Names..... 

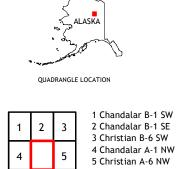


VV



This map was produced to conform with the National Geospatial Program US Topo Product Standard, 2011. A metadata file associated with this product is draft version 0.6.17





ADJOINING QUADRANGLES

6 Chandalar A-1 SW 7 Chandalar A-1 SE 8 Christian A-6 SW



