


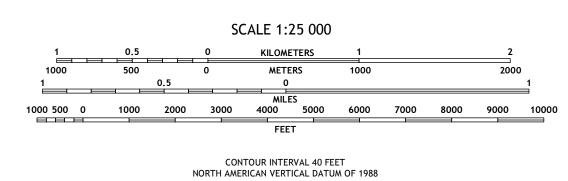


Produced by the United States Geological Survey

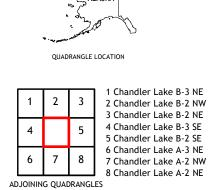


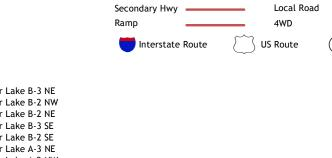
NR

Grid Zone Designat 5W



This map was produced to conform with the National Geospatial Program US Topo Product Standard, 2011. A metadata file associated with this product is draft version 0.6.17





ROAD CLASSIFICATION

Local Connector _____

State Route