
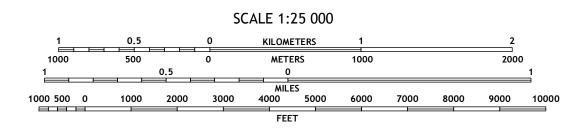


-143.7500°



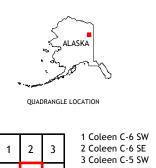
CO

Grid Zone Designation 7W



CONTOUR INTERVAL 20 FEET
NORTH AMERICAN VERTICAL DATUM OF 1988

This map was produced to conform with the
National Geospatial Program US Topo Product Standard, 2011.
A metadata file associated with this product is draft version 0.6.17



ADJOINING QUADRANGLES

4 Coleen B-6 NW 5 Coleen B-5 NW

6 Coleen B-6 SW 7 Coleen B-6 SE 8 Coleen B-5 SW



³92^{000m}E

-143.5000°

