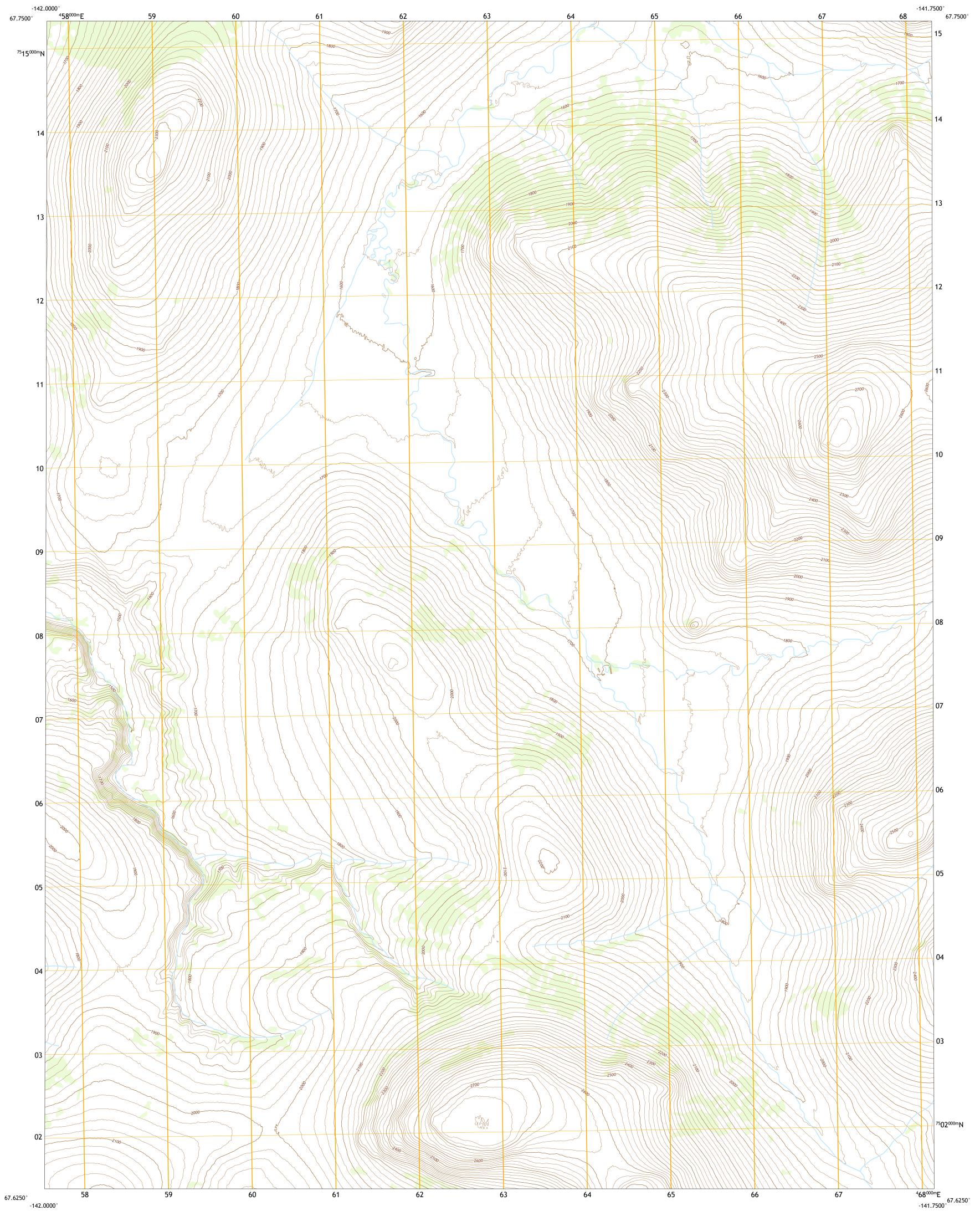





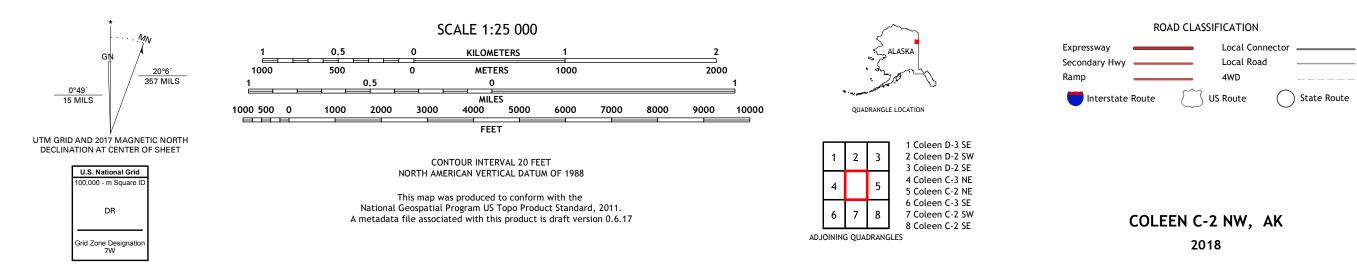
COLEEN C-2 NW QUADRANGLE ALASKA - YUKON-KOYUKUK CENSUS AREA 7.5-MINUTE SERIES





## This map is not a legal document. Boundaries may be generalized for this map scale. Private lands within government reservations may not be shown. Obtain permission before entering private lands.

Imagery......SPOT, © June 2010 - August 2010 Roads......GNIS, Not Available Names..........GNIS, Not Available Hydrography......National Hydrography Dataset, 2001 - 2018 Contours.....National Elevation Dataset, 2018 Boundaries......Multiple sources; see metadata file 2016 - 2017 Public Land Survey System.......BLM, 2008 Wetlands......BLM, 2008



-142.0000°