




Produced by the United States Geological Survey
North American Datum of 1983 (NAD83)
World Geodetic System of 1984 (WGS84). Projection and
1 000-meter grid:Universal Transverse Mercator, Zone 6V

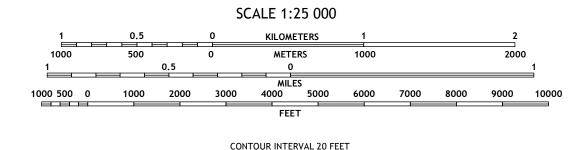
This map is not a legal document. Boundaries may be generalized for this map scale. Private lands within government reservations may not be shown. Obtain permission before entering private lands.

....SPOT, © September 2010

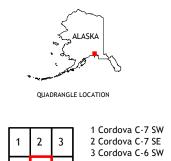


WN

WM





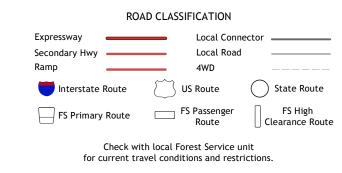


ADJOINING QUADRANGLES

4 Cordova B-7 NW 5 Cordova B-6 NW

6 Cordova B-7 SW 7 Cordova B-7 SE

8 Cordova B-6 SW



CORDOVA B-7 NE, AK 2018