


Produced by the United States Geological Survey North American Datum of 1983 (NAD83) World Geodetic System of 1984 (WGS84). Projection and 1 000-meter grid:Universal Transverse Mercator, Zone 8U

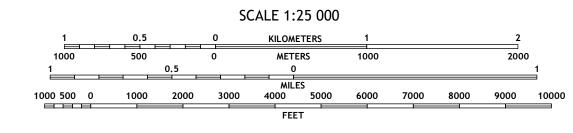
This map is not a legal document. Boundaries may be generalized for this map scale. Private lands within government reservations may not be shown. Obtain permission before entering private lands.

....SPOT, © September 2018 - September 2019

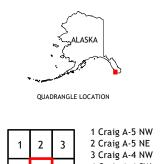


NG PG

NF PF



CONTOURS NOT PRESENT BECAUSE AVAILABLE ELEVATION DATA DO NOT MEET ACCURACY REQUIREMENTS This map was produced to conform with the National Geospatial Program US Topo Product Standard.



ADJOINING QUADRANGLES

4 Craig A-4 SW

5 Dixon Entrance D-5 NW

6 Dixon Entrance D-4 NW



CRAIG A-5 SE, AK 2021

