
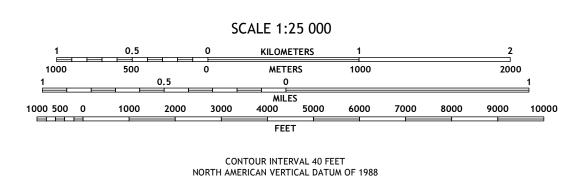
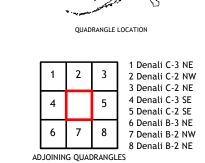


Produced by the United States Geological Survey





This map was produced to conform with the National Geospatial Program US Topo Product Standard, 2011. A metadata file associated with this product is draft version 0.6.17



Secondary Hwy

Interstate Route

Ramp

ROAD CLASSIFICATION

US Route

Local Connector \_\_\_\_\_

State Route

Local Road

4WD