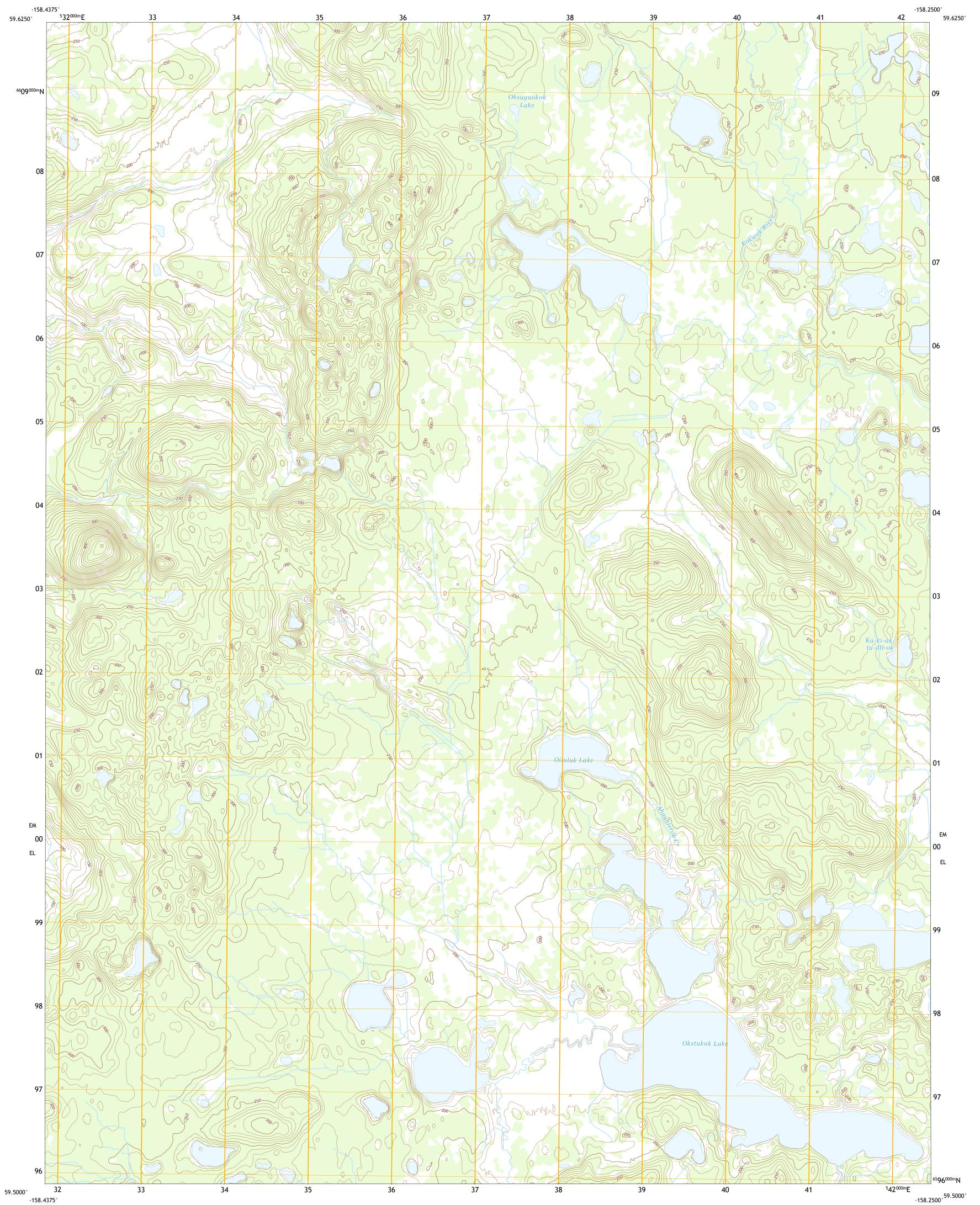
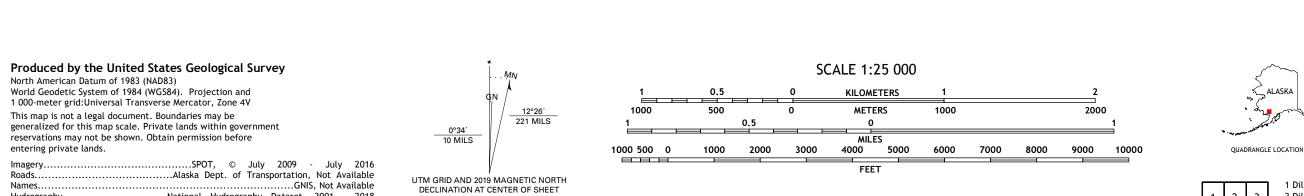




DILLINGHAM C-7 SE QUADRANGLE ALASKA - DILLINGHAM CENSUS AREA 7.5-MINUTE SERIES





U.S. National Grid 100,000 - m Square ID

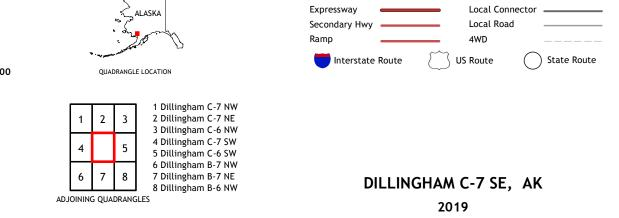
EM

EL

Grid Zone Designatio 4V

CONTOUR INTERVAL 10 FEET NORTH AMERICAN VERTICAL DATUM OF 1988

This map was produced to conform with the National Geospatial Program US Topo Product Standard, 2011. A metadata file associated with this product is draft version 0.6.17



ROAD CLASSIFICATION

entering private lands.