
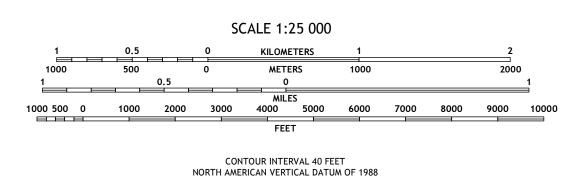


Produced by the United States Geological Survey

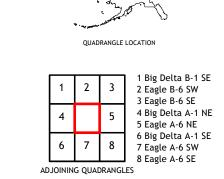


CM

Grid Zone Designation 7W



This map was produced to conform with the National Geospatial Program US Topo Product Standard, 2011. A metadata file associated with this product is draft version 0.6.17



Secondary Hwy ——

Interstate Route

Ramp