


-161.2500°

73

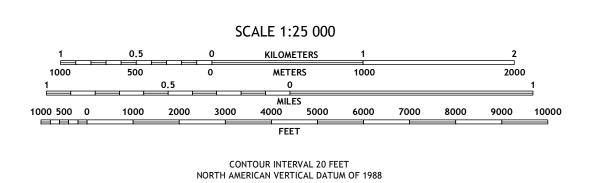


CL

Grid Zone Designation

75

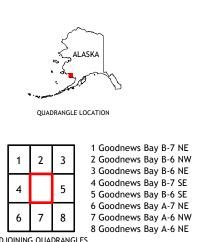
74



This map was produced to conform with the National Geospatial Program US Topo Product Standard, 2011. A metadata file associated with this product is draft version 0.6.17

77

78



ADJOINING QUADRANGLES

80



-161.625°