


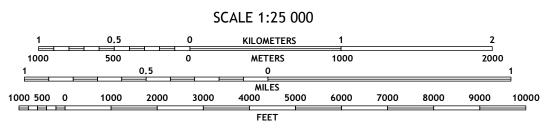
-160.6667°

58.8750°

ImagerySPOT,©July2009RoadsAlaska Dept. of Transportation, Not AvailableNamesGNIS, Not AvailableHydrographyNational Hydrography Dataset, 2000 - 2018ContoursNational Elevation Dataset, 2018BoundariesMultiple sources; see metadata file 2016 - 2017Public Land Survey SystemBLM, 2008WetlandsFWS National Wetlands Inventory 1980 - 1984



Grid Zone Designation



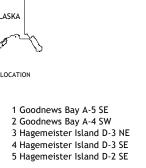
09

CONTOUR INTERVAL 10 FEET NORTH AMERICAN VERTICAL DATUM OF 1988 This map was produced to conform with the National Geospatial Program US Topo Product Standard, 2011. A metadata file associated with this product is draft version 0.6.17



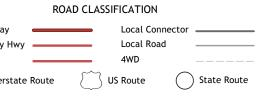
ADJOINING QUADRANGLES

11



Secondary Hwy -Ramp 4WD US Route Interstate Route

413^{000m}E



58.8750° -160.5000°

