
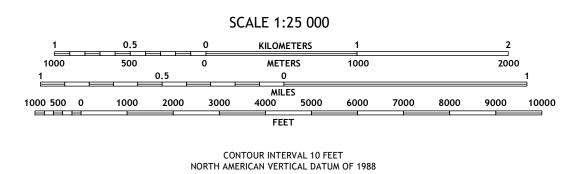


Produced by the United States Geological Survey

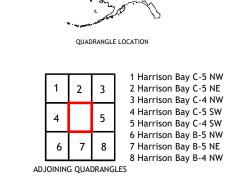


NU

Grid Zone Designat 5W



This map was produced to conform with the National Geospatial Program US Topo Product Standard, 2011. A metadata file associated with this product is draft version 0.6.17



4WD

Secondary Hwy

Interstate Route

Ramp