


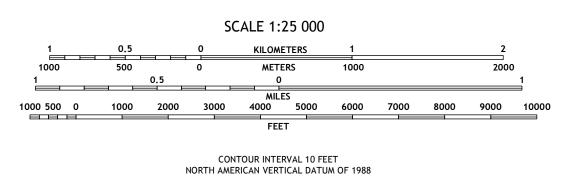
62.2500°

-159.0000°

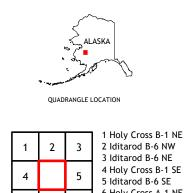


EQ

Grid Zone Designation



This map was produced to conform with the National Geospatial Program US Topo Product Standard, 2011. A metadata file associated with this product is draft version 0.6.17



6 7 8 6 Holy Cross A-1 NE 7 Iditarod A-6 NW 8 Iditarod A-6 NE

ADJOINING QUADRANGLES





-158.7500°