


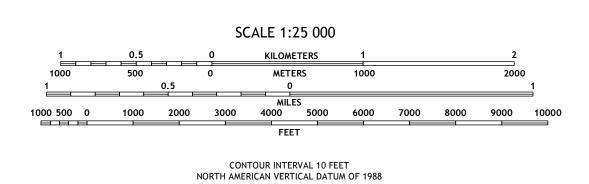
62.8750°

-158.7500°

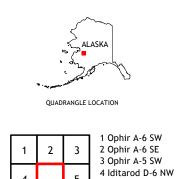


EQ

Grid Zone Designation



This map was produced to conform with the National Geospatial Program US Topo Product Standard, 2011. A metadata file associated with this product is draft version 0.6.17

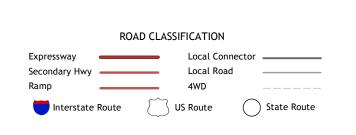


6 7 8 7 Iditared D-6 SE 8 Iditared D-5 SW

ADJOINING QUADRANGLES

5 Iditarod D-5 NW

6 Iditarod D-6 SW



-158.5000°