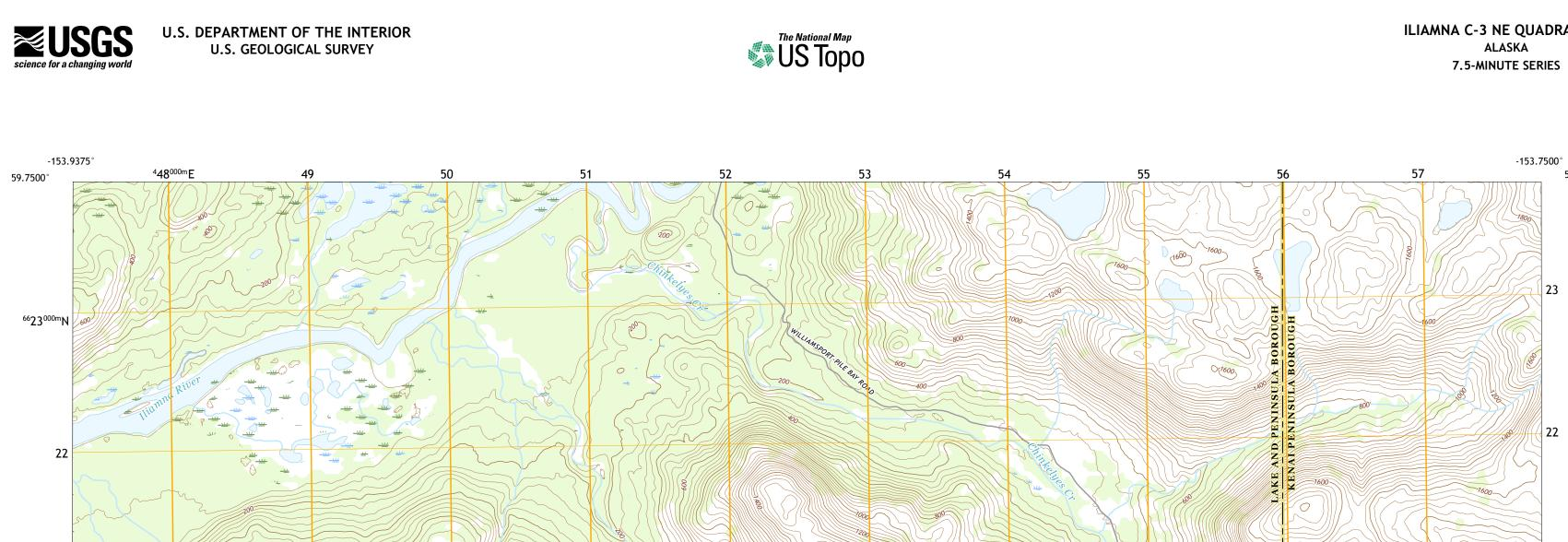
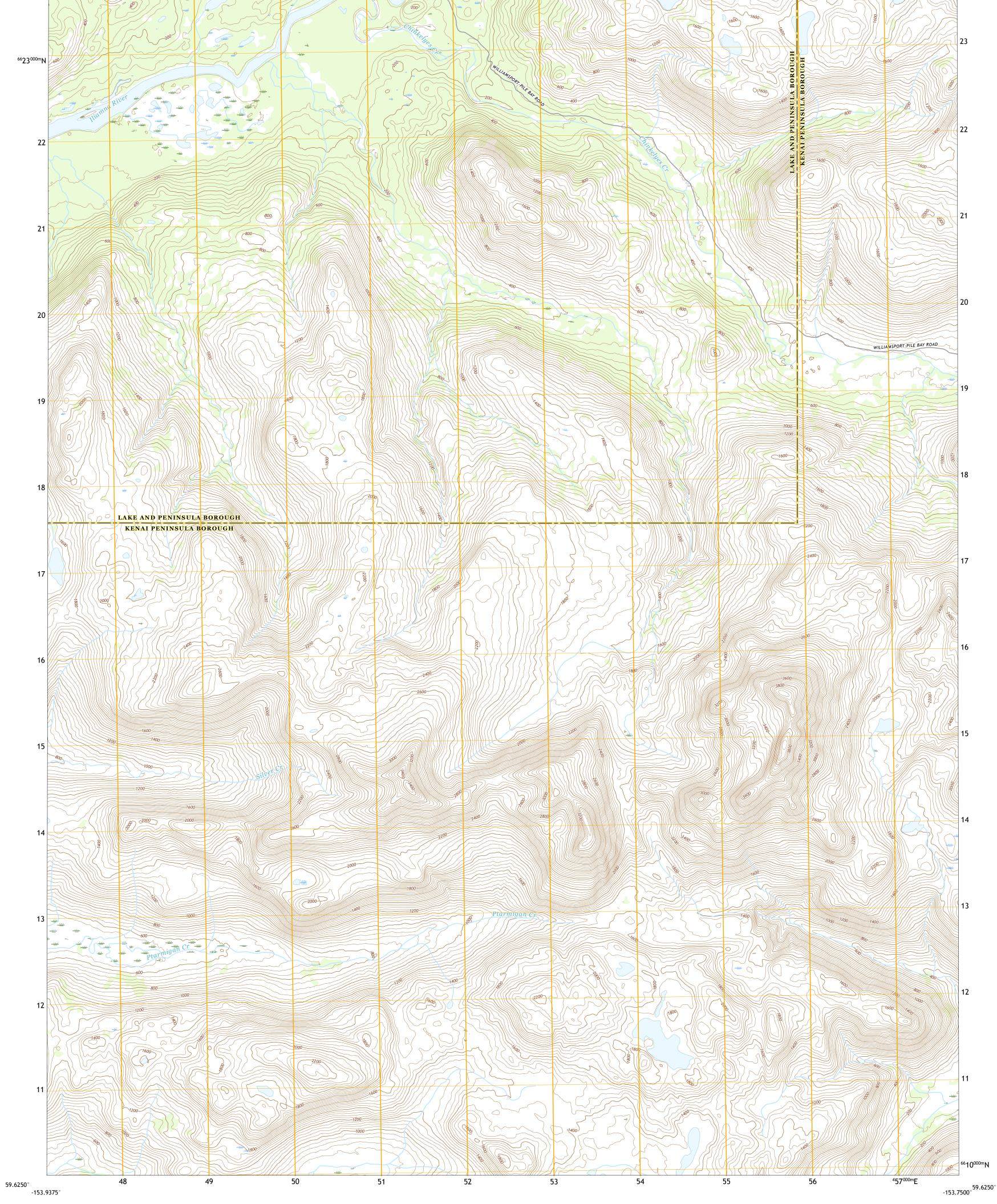


59.7500°



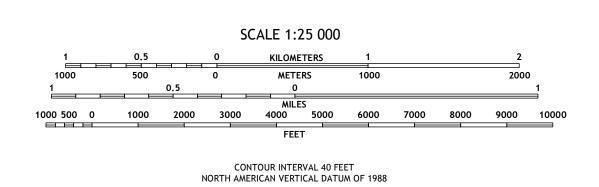




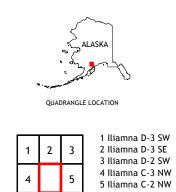


MG

Grid Zone Designation



This map was produced to conform with the National Geospatial Program US Topo Product Standard, 2011. A metadata file associated with this product is draft version 0.6.17



ADJOINING QUADRANGLES

6 Iliamna C-3 SW 7 Iliamna C-3 SE 8 Iliamna C-2 SW

