




World Geodetic System of 1984 (WGS84). Projection and 1 000-meter grid:Universal Transverse Mercator, Zone 8V

This map is not a legal document. Boundaries may be generalized for this map scale. Private lands within government reservations may not be shown. Obtain permission before entering private lands.

.....National Hydrography Dataset, 2002 - 2014
......National Elevation Dataset, 2016
sources; see metadata file 2017
......BLM, 2008 - 2017 Hydrography.....

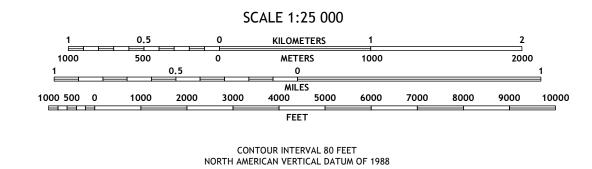
Wetlands

Inventory 1979

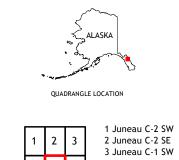


NK

Grid Zone Designati 8V



This map was produced to conform with the National Geospatial Program US Topo Product Standard, 2011. A metadata file associated with this product is draft version 0.6.17

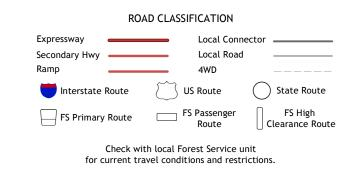


ADJOINING QUADRANGLES

4 Juneau B-2 NW 5 Juneau B-1 NW

6 Juneau B-2 SW 7 Juneau B-2 SE

8 Juneau B-1 SW



JUNEAU B-2 NE, AK 2017

