


Produced by the United States Geological Survey North American Datum of 1983 (NAD83)

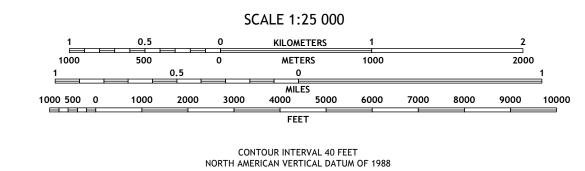
North American Datum of 1983 (NAD83) World Geodetic System of 1984 (WGS84). Projection and 1 000-meter grid:Universal Transverse Mercator, Zone 8V

This map is not a legal document. Boundaries may be generalized for this map scale. Private lands within government reservations may not be shown. Obtain permission before entering private lands.

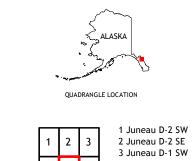


NL

NK



This map was produced to conform with the National Geospatial Program US Topo Product Standard, 2011. A metadata file associated with this product is draft version 0.6.17



ADJOINING QUADRANGLES

4 Juneau C-2 NW 5 Juneau C-1 NW

6 Juneau C-2 SW 7 Juneau C-2 SE

8 Juneau C-1 SW

