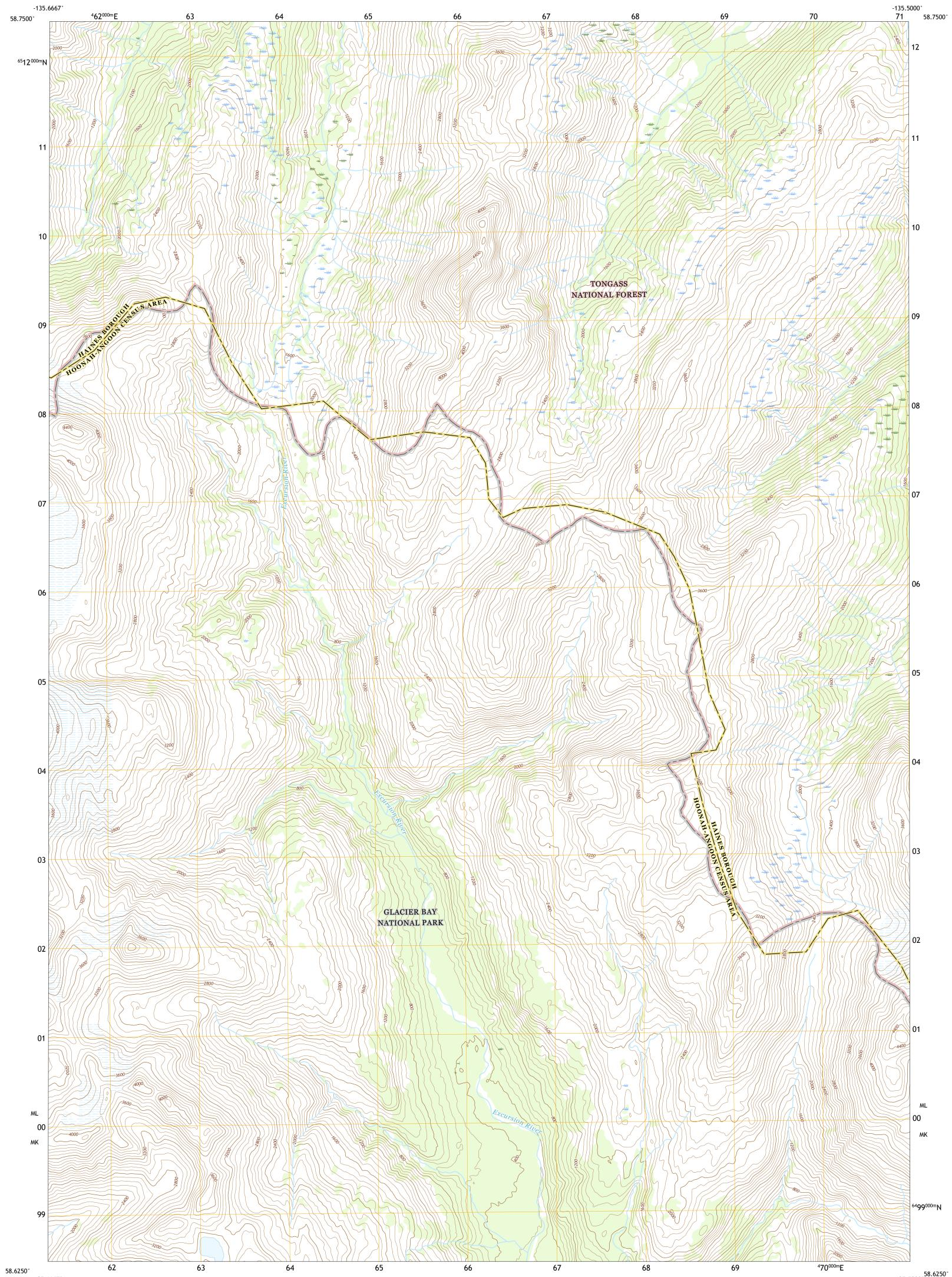


NUTST STRUCT

JUNEAU C-5 NW QUADRANGLE ALASKA 7.5-MINUTE SERIES



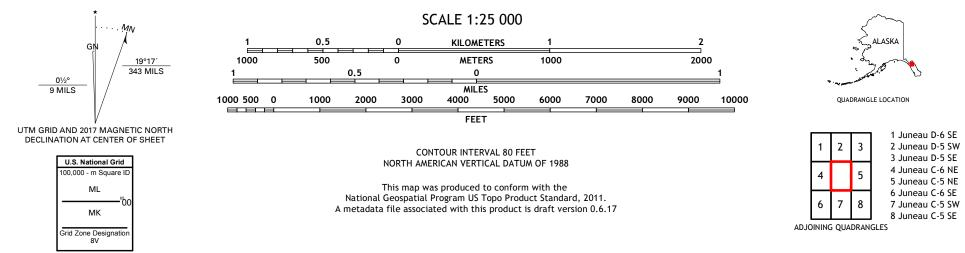
-135.6667°

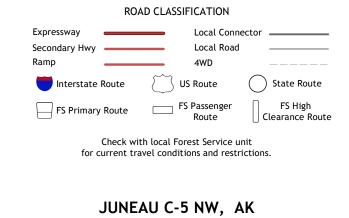
-135.5000°

Produced by the United States Geological Survey North American Datum of 1983 (NAD83) World Geodetic System of 1984 (WGS84). Projection and 1 000-meter grid:Universal Transverse Mercator, Zone 8V

This map is not a legal document. Boundaries may be generalized for this map scale. Private lands within government reservations may not be shown. Obtain permission before entering private lands.

Imagery......SPOT, © September 2010 Roads......SPOT, © September 2010 Roads within US Forest Service Lands........FSTopo Data with limited Forest Service updates, Not Available Names.......GNIS, Not Available Hydrography.....National Hydrography Dataset, 2002 - 2015 Contours.....National Elevation Dataset, 2013 Boundaries.....Multiple sources; see metadata file 2015 - 2016 Public Land Survey System.......BLM, 2008 - 2017 Wetlands.......BKS National Wetlands Inventory 1979 - 1996





2017