
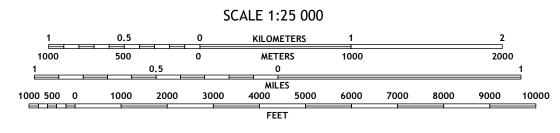


entering private lands. 

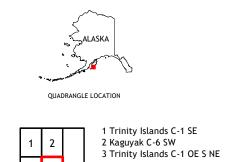


MC

Grid Zone Designation



CONTOURS NOT PRESENT BECAUSE AVAILABLE ELEVATION DATA DO NOT MEET ACCURACY REQUIREMENTS This map was produced to conform with the National Geospatial Program US Topo Product Standard.



ADJOINING QUADRANGLES

