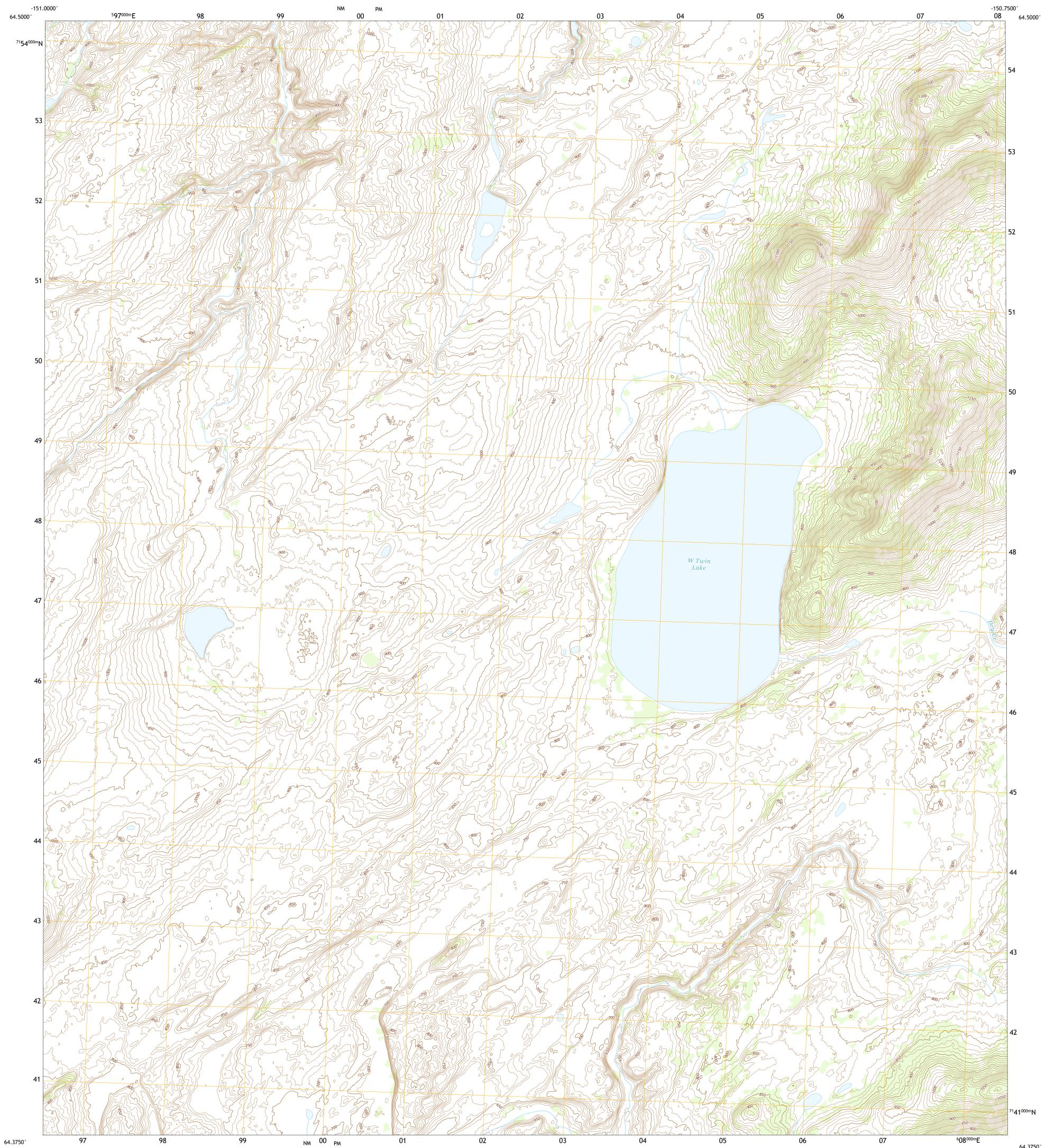
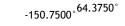


The National Map US Topo

KANTISHNA RIVER B-2 NW QUADRANGLE ALASKA - YUKON-KOYUKUK CENSUS AREA 7.5-MINUTE SERIES

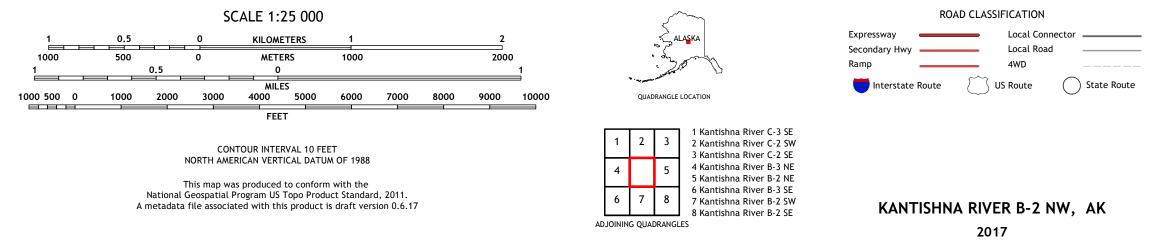


-151.0000°



Produced by the United States Geological Survey North American Datum of 1983 (NAD83) World Geodetic System of 1984 (WGS84). Projection and 1 000-meter grid:Universal Transverse Mercator, Zone 5W M_{N} 1 0.5 000 500 16°34′ 295 MILS 1000 This map is not a legal document. Boundaries may be generalized for this map scale. Private lands within government reservations may not be shown. Obtain permission before 1°55´ 34 MILS entering private lands.SPOT, © September 2010Alaska Dept. of Transportation, Not AvailableGNIS, Not Available Imagery.... Roads..... Names..... UTM GRID AND 2017 MAGNETIC NORTH DECLINATION AT CENTER OF SHEET U.S. National Grid NM PM

> Grid Zone Designat 5W



NSN. 7643016345189