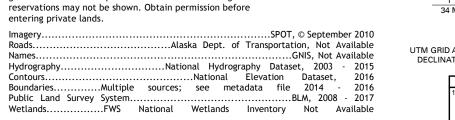





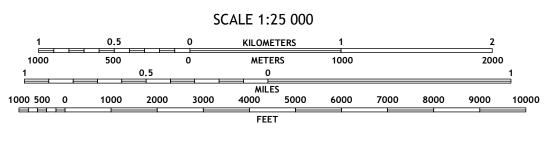
Produced by the United States Geological Survey


North American Datum of 1983 (NAD83) World Geodetic System of 1984 (WGS84). Projection and 1 000-meter grid:Universal Transverse Mercator, Zone 5W

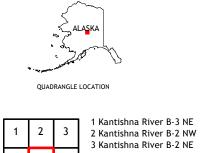




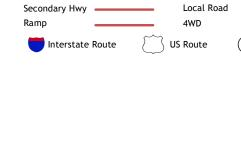
NM







4 Kantishna River B-2 NE
4 Kantishna River B-3 SE
5 Kantishna River B-2 SE
6 Kantishna River A-3 NE
7 Kantishna River A-2 NW
8 Kantishna River A-2 NE



Local Connector \_\_\_\_\_

State Route

ROAD CLASSIFICATION

2017