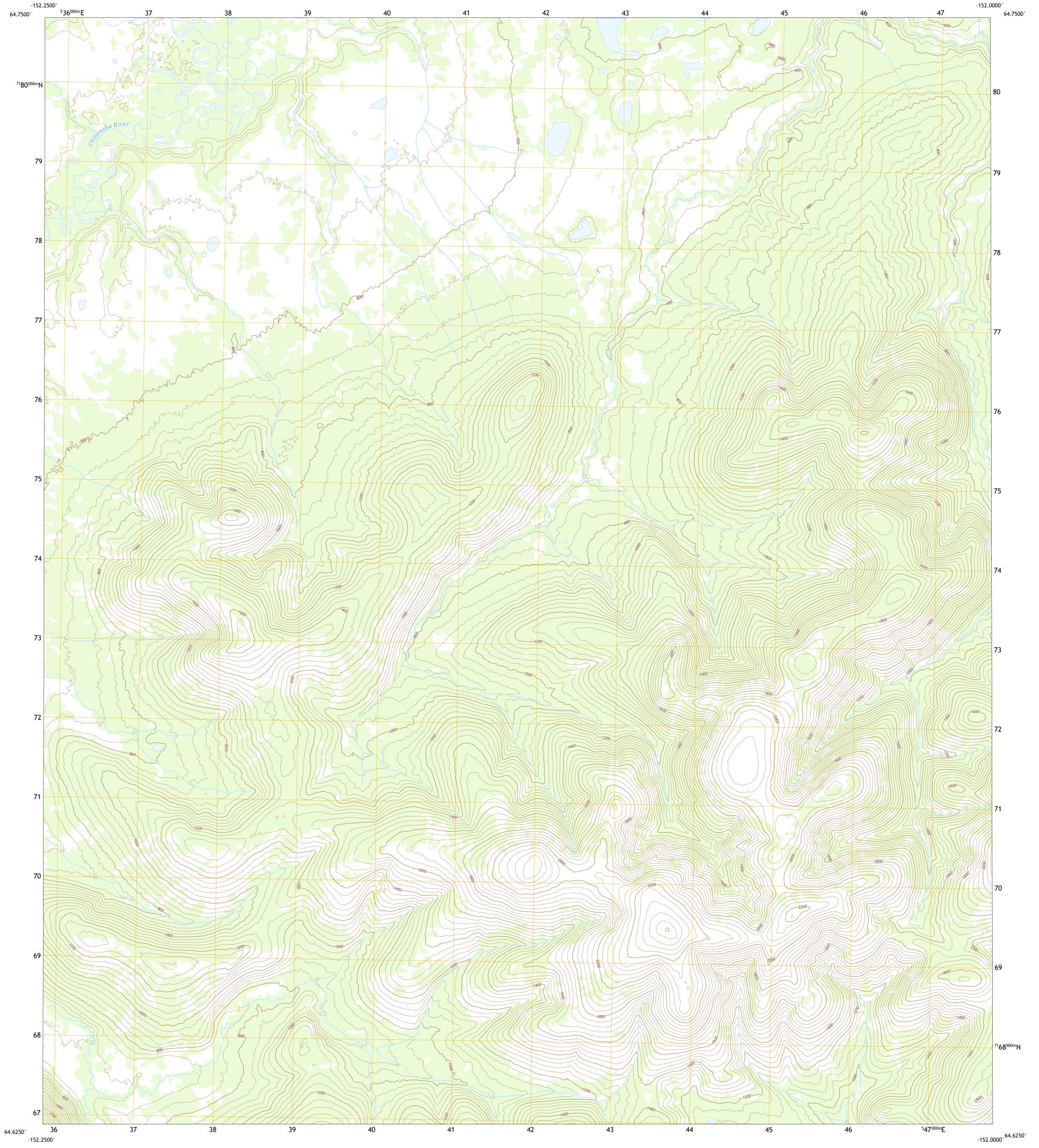
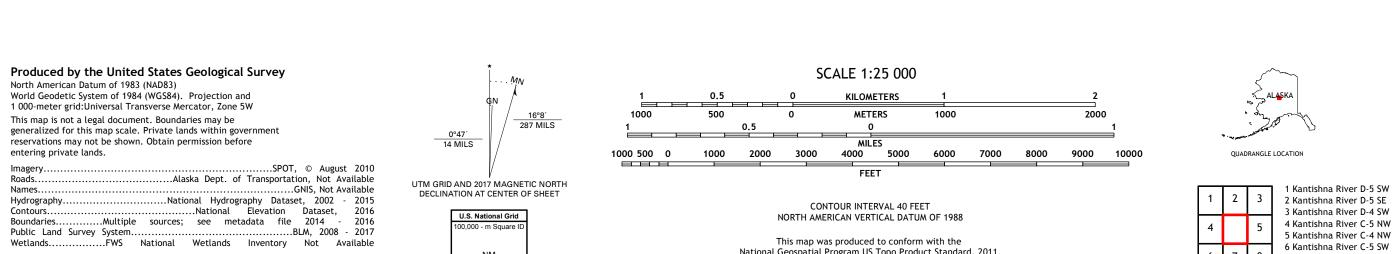




KANTISHNA RIVER C-5 NE QUADRANGLE ALASKA - YUKON-KOYUKUK CENSUS AREA 7.5-MINUTE SERIES

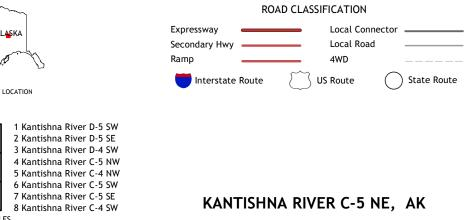




NM

Grid Zone Designation 5W

This map was produced to conform with the National Geospatial Program US Topo Product Standard, 2011. A metadata file associated with this product is draft version 0.6.17



5

8

ADJOINING QUADRANGLES

KANTISHNA RIVER C-5 NE, AK 2017