


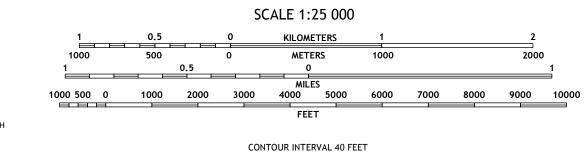


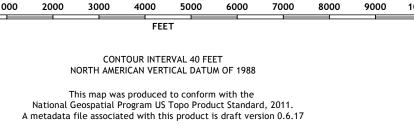
Produced by the United States Geological Survey
North American Datum of 1983 (NAD83)
World Geodetic System of 1984 (WGS84). Projection and
1 000-meter grid:Universal Transverse Mercator, Zone 5V\6V

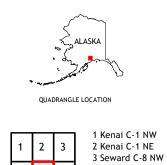
This map is not a legal document. Boundaries may be generalized for this map scale. Private lands within government reservations may not be shown. Obtain permission before



Grid Zone Designati 5V



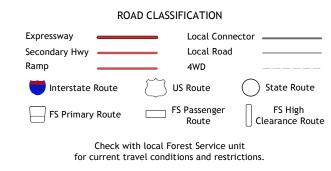




ADJOINING QUADRANGLES

4 Kenai C-1 SW 5 Seward C-8 SW

6 Kenai B-1 NW 7 Kenai B-1 NE 8 Seward B-8 NW



KENAI C-1 SE, AK 2017

