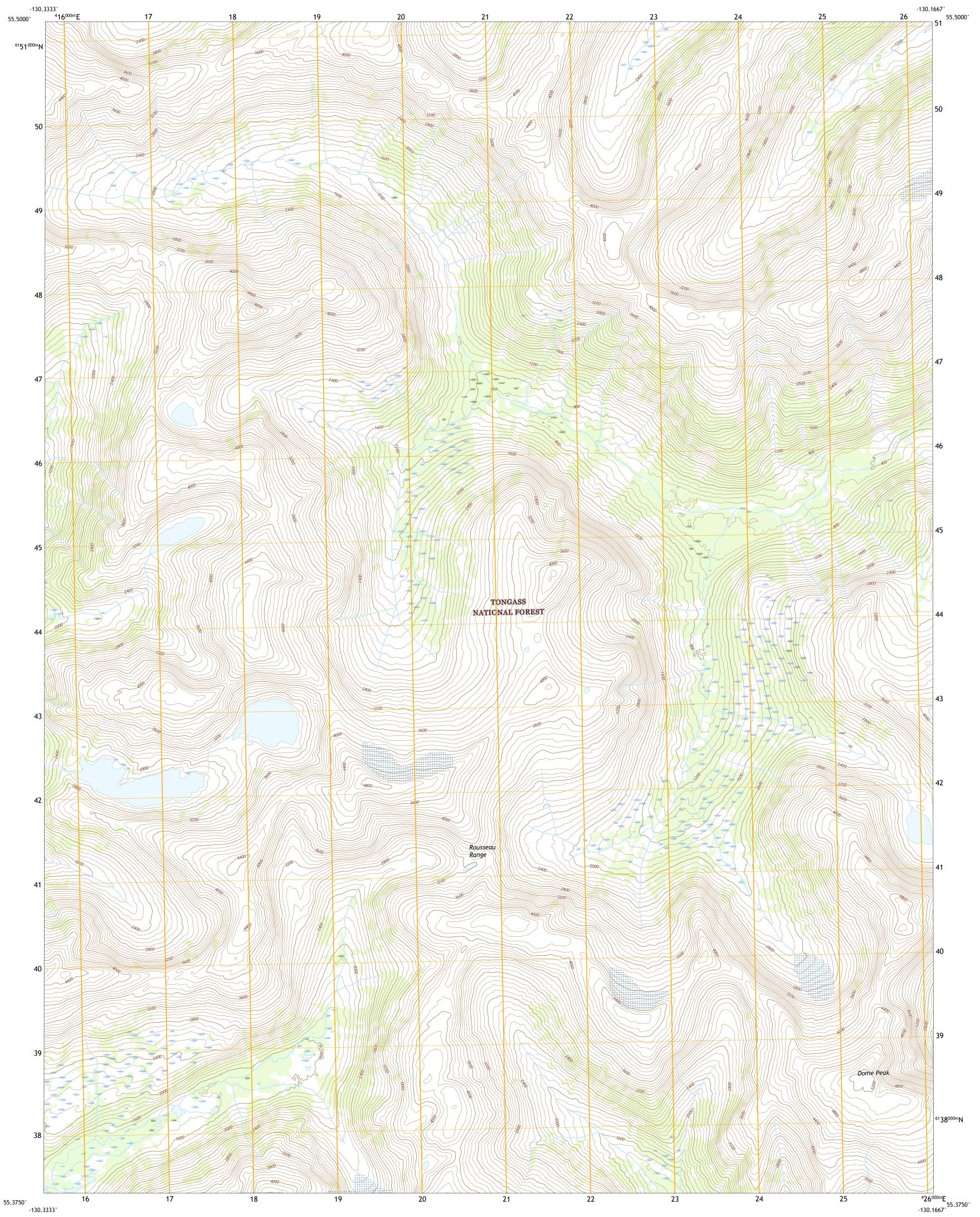


KETCHIKAN B-1 NW QUADRANGLE ALASKA - KETCHIKAN GATEWAY BOROUGH 7.5-MINUTE SERIES




-130.3333°

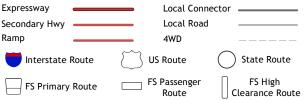
Produced by the United States Geological Survey North American Datum of 1983 (NAD83) World Geodetic System of 1984 (WGS84). Projection and 1 000-meter grid:Universal Transverse Mercator, Zone 9U

This map is not a legal document. Boundaries may be generalized for this map scale. Private lands within government reservations may not be shown. Obtain permission before entering private lands.

Imagery... Roads.....SPOT, © Not Available



ROAD CLASSIFICATION



Check with local Forest Service unit for current travel conditions and restrictions.

KETCHIKAN B-1 NW, AK