




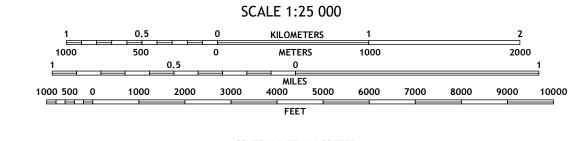
Produced by the United States Geological Survey North American Datum of 1983 (NAD83) World Geodetic System of 1984 (WGS84). Projection and 1 000-meter grid:Universal Transverse Mercator, Zone 9U

This map is not a legal document. Boundaries may be generalized for this map scale. Private lands within government reservations may not be shown. Obtain permission before

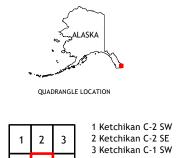


VB

Grid Zone Designati 9U



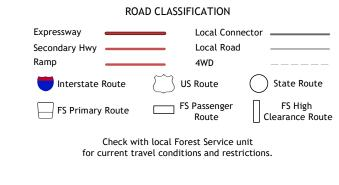
CONTOUR INTERVAL 80 FEET NORTH AMERICAN VERTICAL DATUM OF 1988 This map was produced to conform with the National Geospatial Program US Topo Product Standard.



ADJOINING QUADRANGLES

4 Ketchikan B-2 NW 5 Ketchikan B-1 NW

6 Ketchikan B-2 SW 7 Ketchikan B-2 SE 8 Ketchikan B-1 SW



KETCHIKAN B-2 NE, AK 2021

