


Produced by the United States Geological Survey North American Datum of 1983 (NAD83) World Geodetic System of 1984 (WGS84). Projection and 1 000-meter grid:Universal Transverse Mercator, Zone 9U

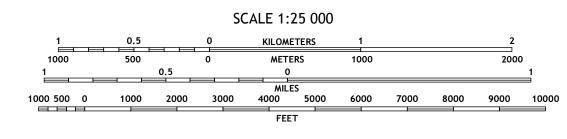
This map is not a legal document. Boundaries may be generalized for this map scale. Private lands within government reservations may not be shown. Obtain permission before entering private lands.

....SPOT, Not Available 



UC

UB

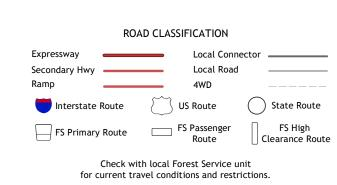


CONTOUR INTERVAL 80 FEET NORTH AMERICAN VERTICAL DATUM OF 1988

This map was produced to conform with the National Geospatial Program US Topo Product Standard, 2011. A metadata file associated with this product is draft version 0.6.17

1 Bradfield Canal A-3 SW 2 Bradfield Canal A-3 SE 3 Bradfield Canal A-2 SW 4 Ketchikan D-3 NW 5 Ketchikan D-2 NW 6 Ketchikan D-3 SW 7 Ketchikan D-3 SE 8 Ketchikan D-2 SW

ADJOINING QUADRANGLES



KETCHIKAN D-3 NE, AK 2018

