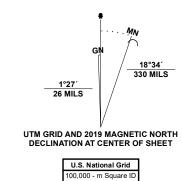


Produced by the United States Geological Survey North American Datum of 1983 (NAD83) World Geodetic System of 1984 (WGS84). Projection and 1 000-meter grid:Universal Transverse Mercator, Zone 9U

This map is not a legal document. Boundaries may be generalized for this map scale. Private lands within government reservations may not be shown. Obtain permission before



UC

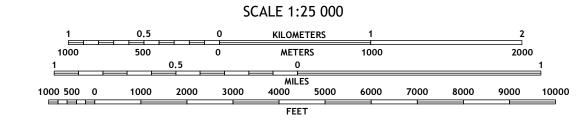
UB

Grid Zone Designation

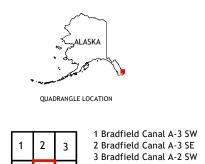
9V

9U

56°N



CONTOUR INTERVAL 80 FEET NORTH AMERICAN VERTICAL DATUM OF 1988 This map was produced to conform with the National Geospatial Program US Topo Product Standard.



ADJOINING QUADRANGLES

4 Ketchikan D-3 NW 5 Ketchikan D-2 NW

6 Ketchikan D-3 SW 7 Ketchikan D-3 SE 8 Ketchikan D-2 SW



KETCHIKAN D-3 NE, AK 2021

ROAD CLASSIFICATION

Local Connector \_\_\_\_\_