




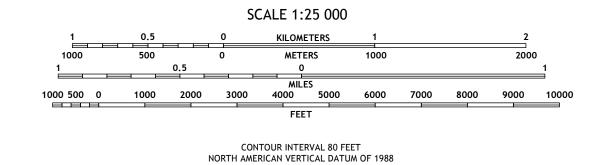
Produced by the United States Geological Survey
North American Datum of 1983 (NAD83)
World Geodetic System of 1984 (WGS84). Projection and
1 000-meter grid:Universal Transverse Mercator, Zone 9U

This map is not a legal document. Boundaries may be generalized for this map scale. Private lands within government reservations may not be shown. Obtain permission before

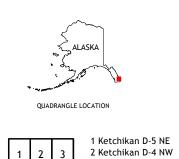


UB

Grid Zone Designati 9U



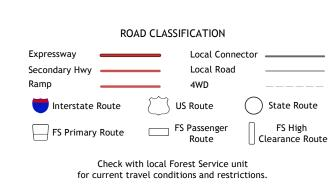
This map was produced to conform with the National Geospatial Program US Topo Product Standard, 2011. A metadata file associated with this product is draft version 0.6.17



ADJOINING QUADRANGLES

3 Ketchikan D-4 NE 4 Ketchikan D-5 SE 5 Ketchikan D-4 SE

6 Ketchikan C-5 NE 7 Ketchikan C-4 NW 8 Ketchikan C-4 NE



KETCHIKAN D-4 SW, AK 2017

